Epochs, events and episodes: Marking the geological impact of humans

Colin N. Waters, Mark Williams, Jan Zalasiewicz, Simon D. Turner, Anthony D. Barnosky, Martin J. Head, Scott L. Wing, Michael Wagreich, Will Steffen, Colin P. Summerhayes, Andrew B. Cundy, Jens Zinke, Barbara Fiałkiewicz-Kozieł, Reinhold Leinfelder, Peter K. Haff, J.R. McNeill, Neil L. Rose, Irka Hajdas, Francine M.G. McCarthy, Alejandro Cearreta, Agnieszka Gałuszka, Jaia Syvitski, Yongming Han, Zhisheng An, Ian J. Fairchild, Juliana A. Ivar do Sul, Catherine Jeandel



PII: S0012-8252(22)00255-0

DOI: https://doi.org/10.1016/j.earscirev.2022.104171

Reference: EARTH 104171

To appear in: Earth-Science Reviews

Received date: 8 June 2022

Revised date: 20 August 2022

Accepted date: 30 August 2022

Please cite this article as: C.N. Waters, M. Williams, J. Zalasiewicz, et al., Epochs, events and episodes: Marking the geological impact of humans, *Earth-Science Reviews* (2022), https://doi.org/10.1016/j.earscirev.2022.104171

This is a PDF file of an article that has undergone enhancements after acceptance, such as the addition of a cover page and metadata, and formatting for readability, but it is not yet the definitive version of record. This version will undergo additional copyediting, typesetting and review before it is published in its final form, but we are providing this version to give early visibility of the article. Please note that, during the production process, errors may be discovered which could affect the content, and all legal disclaimers that apply to the journal pertain.

 $\ @$  2022 Published by Elsevier B.V.

#### Epochs, events and episodes: marking the geological impact of humans

Colin N. Waters<sup>a</sup>, Mark Williams<sup>a</sup>, Jan Zalasiewicz<sup>a</sup>, Simon D. Turner<sup>b</sup>, Anthony D. Barnosky<sup>c</sup>, Martin. J. Head<sup>d</sup>, Scott L. Wing<sup>e</sup>, Michael Wagreich<sup>f</sup>, Will Steffen<sup>g</sup>, Colin P. Summerhayes<sup>h</sup>, Andrew B. Cundy<sup>i</sup>, Jens Zinke<sup>a</sup>, Barbara Fiałkiewicz-Kozieł<sup>j</sup>, Reinhold Leinfelder<sup>k</sup>, Peter K. Haff<sup>l</sup>, J.R. McNeill<sup>m</sup>, Neil L. Rose<sup>b</sup>, Irka Hajdas<sup>n</sup>, Francine M.G. McCarthy<sup>d</sup>, Alejandro Cearreta<sup>o</sup>, Agnieszka Gałuszka<sup>p</sup>, Jaia Syvitski<sup>q</sup>, Yongming Han<sup>r</sup>, Zhisheng An<sup>r</sup>, Ian J. Fairchild<sup>s</sup>, Juliana A. Ivar do Sul<sup>t</sup>, and Catherine Jeandel<sup>u</sup>.

<sup>a</sup>School of Geography, Geology and the Environment, University of Leicester, University Road, Leicester LE1 7RH, UK

<sup>b</sup>Environmental Change Research Centre, Department of Geography, University College London, Gower Street, London WC1E 6BT, UK

<sup>c</sup>Jasper Ridge Biological Preserve and Department of Biology, Stanford, CA 94305, USA

dDepartment of Earth Sciences, Brock University, 1812 Sir Isanc Brock Way, St. Catharines, Ontario L2S 3A1, Canada

e Department of Paleobiology, Smithsonian Museum of Natural History, 10th Street and Constitution Avenue, NW, Washington, DC 20560, USA

fDepartment of Geology, University of Vienna, A-109€ ∵enna, Austria

Fenner School of Environment and Society, Aug. ralian National University, Canberra, ACT 0200, Australia

hScott Polar Research Institute, Cambridge University, Lensfield Road, Cambridge CB2 1ER, UK

School of Ocean and Earth Science, University of Southampton, National Oceanography Centre, Southampton, UK

Biogeochemistry Research Unit, ביולוגים of Geoecology and Geoinformation, Adam Mickiewicz University, Krygowskiego 10. ביותות Poland

kDepartment of Geolog ाव िटांड nces, Freie Universität Berlin, Malteserstr. 74-100/D, 12249 Berlin, Germany

<sup>I</sup>Nicholas School of the Environment, Duke University, 9 Circuit Drive, Box 90238, Durham, NC 27708, USA

<sup>m</sup>Georgetown University, Washington DC, USA

"Laboratory of Ion Beam Physics, ETH Otto-Stern-Weg 5, 8093 Zurich, Switzerland

<sup>o</sup>Departamento de Geología, Facultad de Ciencia y Tecnología, Universidad del País Vasco UPV/EHU, Apartado 644, 48080 Bilbao, Spain

<sup>P</sup>Geochemistry and the Environment Division, Institute of Chemistry, Jan Kochanowski University, 7 Uniwersytecka St, 25-406 Kielce, Poland

<sup>q</sup>INSTAAR and CSDMS, University of Colorado, Boulder, CO, USA.

<sup>r</sup>State Key Laboratory of Loess and Quaternary Geology, Institute of Earth Environment, Chinese Academy of Sciences, Xi'an 710061, China

<sup>s</sup>School of Geography, Earth and Environmental Sciences, University of Birmingham, Birmingham B15 2TT, UK

<sup>t</sup>Leibniz Institute for Baltic Sea Research Warnemüende (IOW), Rostock, Germany

<sup>u</sup>LEGOS, Université de Toulouse, CNES, CNRS, IRD, UPS, 14 avenue Édouard Belin, 31400 Toulouse, France

\* Corresponding author.

E-mail address: cw398@leicester.ac.uk (C.N. Waters).

#### **Abstract**

Event stratigraphy is used to help characterise the Anthropocene as a chronostratigraphic concept, based on analogous deep-time events, for which we provide a novel categorization. Events in stratigraphy are distinct from extensive, time-transgressive 'episodes' – such as the global, highly diachronous record of anthropogenic change, termed here an Anthropogenic Modification Episode (AME). Nested within the AME are many geologically correlatable events, the most notable being those of the Great Acceleration Event Array (GAEA). This isochronous array of anthropogenic signals represents brief, unique events evident in geological deposits, e.g.: onset of the radionuclide 'bombspike'; appearance of novel organic chemicals and fuel ash particles; marked changes in patterns of sedimentary deposition, heavy metal contents and carbon/nitrogen isotopic ratios; and ecosystem changes leaving a global fossil record; all around the mid-20<sup>th</sup> century. The GAEA reflects a fundamental transition of the Earth System to a new state in which many parameters now lie beyond the range of Holocene variability. Globally near-instantaneous events an provide robust primary guides for chronostratigraphic boundaries. Given the intensity, mar, increase, planetary significance and global isochroneity of the GAEA, it provides a suitable level for recognition of the base of the Anthropocene as a series/epoch.

Keywords: Anthropocene, Anthropogenic Modification Episoc'a, chronostratigraphy, Great Acceleration Event Array

#### 1. Introduction

Following extensive conceptual analysis since its inauguration in 2009, the Anthropocene Working Group (AWG) of the Subcommission on Quaternary Stratigraphy (SQS), itself a constituent body of the International Commission on Stratigraphy (ICS), held a binding supermajority vote in 2019. This recommended (AWG, 2019): (1) defining the Anthropocene as an official unit within the International Chronostratigraphic Chart (ICC; Cohen et al., 2013), which serves as the basis for the international Geological Time Scale (GTS), and (2) that the primary guide for the base should be one of the stratigraphic signals around the mid-20<sup>th</sup> century (Zalasiewicz et al., 2017, 2020). Active research now proceeds on 12 reference sections, many of which are likely to be proposed as potential Global boundary Stratotype Sections and Points (GSSPs) and auxiliary sections (Waters et al., 2018; Head et al., 2021). An intrinsic feature of all Phanerozoic units in the GTS is that they are defined at their base by a GSSP that fixes a physical isochronous level for global correlation. The age assigned to any GSSP is subject to revision and refinement or fixed L agreement (Head, 2019), but its stratigraphic position is not subject to revision.

Gibbard et al. (2021, 2022) proposed that the Anthropocene be considered an informal 'geological event' rather than a formally defined chronostratigraphic unit vithin the GTS, claiming that formal definition would limit its utility across disciplines. This proposed 'geological event', primarily an interdisciplinary concept (Head et al., 2022a), describes a time-transgressive (diachronous) interval encompassing tens of thousands of years of progressive human cultural and societal development and impact. It contrasts starkly with the proposed formal definition of the Anthropocene marked by an isochronous array of global events that record a tandamental transition of the Earth System to a new state in which many parameters lie outside the range of Holocene variability.

But these are not mutually exclusive alternatives: rather they represent very different and potentially complementary concepts (Head et al., 2022a, in press). Formal chronostratigraphy combined with informal event stratigraphy, have been used to study many intervals of Earth history. The case for a chronostratigraphic Anthropocene at the rank of series/epoch with a base defined by mid-20<sup>th</sup> century sedimentary and biological markers has already been extensively detailed (Head et al., 2021; Syvitski et al., 2020, 2023: Waters et al., 2016, 2018; Williams et al., 2022; Zalasiewicz et al., 2017, 2019a, 2020). These deconstrate overwhelming evidence for a human-generated geological epoch, an issue not the focus of this paper.

We examine here how examine here how examine the beginning of an Anthropocene epoch while also recognizing the gradual build-up of anthropogenic modifications to the planet that unfolded during the Pleistocene and Holocene. We examine the deep-time examples used by Gibbard et al. (2021), and also other types of phenomena. We show that what are referred to as geological 'events' in the literature are highly variable and often diverge from the original 'event' concept and from stratigraphic guidelines. We clarify this broad spectrum of 'event' interpretations and show how a highly resolved event concept can support, rather than oppose, a proposed Holocene—Anthropocene chronostratigraphic boundary through what we term the Great Acceleration Event Array (GAEA). In this context, we show how an extended diachronous 'event' sensu Gibbard et al. (2021, 2022), most closely corresponding to a multi-factor and multi-scalar 'Anthropogenic Modification Episode' (AME), relates to the recognition of an Anthropocene epoch in the geological record with an effectively traceable isochronous boundary.

## 2. The definition of event stratigraphy

An 'event' in geology "expresses a happening, not an interval, either of time or of rock strata" (Salvador, 1994, p. 73). It has no formal stratigraphic status and is not one of the hierarchical ranks of units within the ICC, which forms the basis of the GTS. Unlike formal chronostratigraphic units, which are defined at their base by a GSSP or 'golden spike', events do not have formally fixed boundaries. However, their stratigraphic expressions are typically clear enough for use in local, regional or global correlation and in general communication. Salvador (1994, p. 79) stated that "major events...may constitute desirable points for the boundary-stratotypes of stages", and this is of relevance to many of the examples outlined below. Events are intrinsic features of the entire geological column and are the phases of sudden change that stand out from intervals of continuity and stability; they have driven the formulation of stratigraphy from the early days of the discipline.

Ager (1973, p. 63) introduced event stratigraphy as the method "...ir which we correlate not the rocks themselves, on their intrinsic petrological characters, nor the foss." s. but the events such as the Triassic transgressions...". Salvador (1994, p. 117) reiterated this definition and noted that numerous subsequent authors have defined 'events' as used in event stratigraphy as "...short-term phenomena — explosive volcanism, rapid tectonic movements, abrupt changes or sea level, climatic cycles, storms, distinctive sedimentologic and biologic events, and even extracerrestrial or other 'rare events' at any scale". Event stratigraphy then refers to the stratigraphical traces left behind, which are typically brief and not significantly diachronous and can be depositional, erosional or geochemical (Rawson et al., 2002). Indeed, Ager (1973) specifically valued events because they may produce isochronous signals that transect diachronous facies boundaries (cond et al., 2022a, in press). Events may be commonly recognised by more descriptive names, such as an 'excursion', 'crisis', 'termination' or 'reversal', but are included in this appraisal and the events with the widely understood definition of an event.

Events can also range in scale from the local such as storm events producing tempestites, to regional, such as large volcanic eruptions or glacial/interglacial transitions, to global, such as oceanic anoxic events or major bolide imparts (Fig. 1). Events also range from triggering local or regional environmental perturbations, to crusing global-scale realignment of components of the Earth System. By definition, the word report is singular, referring to something unusual, or of some importance (Collins English Dictionary, Merriam-Webster Dictionary, Oxford English Dictionary). However, this term has also been extended to processes that are prolonged and multi-factorial. Some of these quoted 'events' represent significant spans of time and strata, and so are better considered as 'episodes' (Fig. 1). The North American Stratigraphic Code defines 'Episode' as: "...the unit of highest rank and greatest scope in hierarchical classification" of diachronic units (reiterated by Salvador 1994, p. 117), and providing "...a means of comparing the spans of time represented by stratigraphic units with diachronous boundaries at different localities..." (NACSN, 2005, p. 1584).

An 'event' then represents a happening in time, and its stratigraphic expression forms the basis of event stratigraphy. Events have been used variably to label phenomena that unfold as a continuum in the geological record over many different time scales. We arrange them into three types (Fig. 1): Types 1 and 2 being considered 'events', and Type 3 as 'episodes':

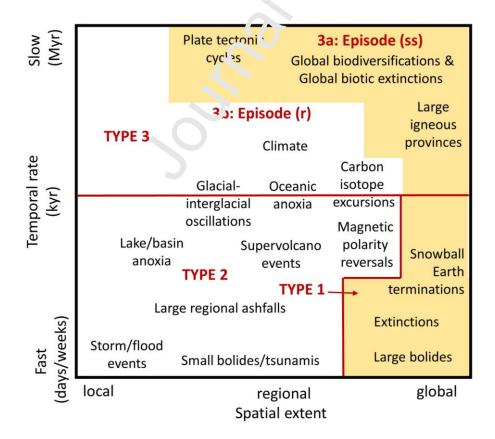
• Type 1 phenomena are global and have onsets and/or terminations associated with rapid rates of process change over brief time intervals (effectively days to thousands of years). They represent a change of state in one or more subsystems of the Earth System to something outside the previous norm, a change with consequences that may be prolonged or essentially permanent.

- Type 2 phenomena are of brief duration (days to thousands of years), may range from local to global and do not change the functioning of the Earth System (or any of its subsystems) outside the previous bounds of variability.
- Type 3 phenomena are long-lived (tens of thousands to millions of years), global and broadly are markedly time-transgressive with slow rates of process change. These are more suitably termed 'episodes'. However, such episodes commonly have nested within them one or more Type 1 or 2 events, which can occur internally or mark the start or end of the episode.

Table 1 gives examples (selectively described below) of important and commonly recognized 'events' and 'episodes' in the geological column. Note that most events in the geological column do not guide or define chronostratigraphic boundaries, but some examples that do are provided in this table.

# 3. 'Events' and 'Episodes' in the geological record and their relation to chronostratigraphy

We describe examples of event stratigraphy here categorized as Tyr e 1 and 2 events; the former involving Earth System modifications, and the latter not. This is followed by a description of episodes, as Type 3 phenomena. The 'events' exemplified by Sibbard et al. (2021) — the Great Oxidation Event, the Great Ordovician Biodiversification Fvent, an unnamed 'event' of continental invasion by land plants during the Devonian, and the Quaternary 'Anthropocene Event' — fall outside the norms of event stratigraphy, being grade' or all and geologically protracted, with multiple causes and effects that vary widely across time and coace (Table 1). They represent major, stateshifting transformations of the Earth System. The categorized as Type 3a episodes. Episodes that do not change the state of the Earth System as a wable are categorized here as Type 3b episodes.



**Fig. 1.** Comparison of approximate spatial and temporal ranges of event (Types 1 and 2) and episode (Type 3) processes, outlined in this study. Boxes in yellow denote permanent Earth System shifts, with episodes distinguished as state-shifting (ss) or reversible (r).



Journal Pre-proof

Table 1. Laumples of phenomena that mastrate distinctions between type 1 and type 2 fevents) and type 3 fepisodes). Cit — carbon isotope excursion.

Selected event/episode arranged chronologically from oldest to youngest	Suggested or known causal mechanism(s)	Major geological expressions	Geologica I Time	Onset or geological time range	Duration	Coincident with chronostratigraphic boundary	Ty pe	Useful references
				Archean – Proterozoic				
Origin of life	Biological Oxygenic	Biotic Lithological/	Hadean Proterozoi	~4.1–3.6 Ga	unknown	No	3a	Catling and Zahnle (2020)
Great Oxidation/Oxygenation	photosynthesis	Mineral	c Proterozoi	~2.4–2.07 Ga	100s Myr	No*1	3a	Poulton et al. (2021)
Lomagundi CIE	Oceanographic Tectonic/Environ	Isotopic	c Neoproter	~2.3–2.1 Ga	200–300 Myr		3b	Prave et al. (2022) Hoffman et al. (2017);
Sturtian panglacial termination	mental	Lithological	ozoic Neoproter	~659 Ma	?1–10 kyr	Not y t defined	1	Zhou et al. (2019) Hoffman et al. (2017);
Marinoan panglacial termination	Environmental	Lithological	ozoic	~635 Ma	?1–10 kyr	'es /Jasal Ediacaran)	1	Zhou et al. (2019)
			P	hanerozoic – lower Paleoz	oic			
Cambrian Explosion	Biological/Enviro nmental	Biotic/Litholo gical	Cambrian	~539–509 Ma	10. Myr	No	3a	Servais and Harper (2018)
Drumian CIE (DICE)	Oceanographic	Isotopic Biotic/Isotopi	Cambrian	~504.5 Ma	>4 Myı	Overlies basal Drumian	3b	LeRoy et al. (2021); Yang et al. (2021)
Steptoean Positive CIE (SPICE) Great Ordovician	Oceanographic Biological/Enviro	C	Cambrian Ordovicia	~497–451	~3 Myr	No	3b	LeRoy et al. (2021)
Biodiversification	nmental	Biotic	n	~49 <sub>2</sub> -445 Mia	10s Myr	No Straddles basal	3a	Servais et al. (2021)
Ireviken	Climate/Oceano	Biotic/Isotopi		<sup>4</sup> 4. <sup>2</sup> 3.5–432 Ma	~1.5 Myr	Sheinwoodian	3a	Calner (2008); Melchin et
Mulde	graphic	С	Silu-ian	~428.5–426.7 Ma	~1.8 Myr	Underlies basal Gorstian	3a	al. (2020)
Lau			<u> </u>	~423.8–423.3 Ma	~0.5 Myr	No	3a	
Phanerozoic – upper Paleozoic								
Lower and Upper Kellwasser	Climate/Oceano graphic	Biotic / ואינייט כ Biotic/Isotopi	Devonian	~372.54–371.87±0.108 Ma	86–96 and 100–130 kyr	Underlies basal Famennian Underlies and	3a	Carmichael et al. (2019)
Hangenberg End Permian extinction	Climate	c Biotic/Isotopi	Devonian	~359 Ma	100–300 kyr	straddlesbasal Tournaisian	3a	Becker et al. (2020)
(terrestrial expression) End Permian extinction (marine	Volcanic	c Biotic/Isotopi	Permian	~251.9 Ma 251.941±0.037–	~1 Myr	Yes (basal Induan)	3a	Viglietti et al. (2021)
expression)	Volcanic	c	Permian	251.880±0.031 Ma	61±48 kyr	Yes (basal Induan)	3a	Burgess et al. (2014)
				Phanerozoic – Mesozoic	•			
Tempestites in Upper Muschelkalk Limestones	Storm	Lithological	Triassic	~240 Ma	hours/days	No	2	Aigner (1982)
End Triassic extinction Multi-phased Pliensbachian-	Volcanic	Biotic	Triassic	~201.51–201.36 Ma	>200 kyr	Yes (basal Hettangian)	3a	Lindström et al. (2017)
Toarcian extinction	Volcanic	Biotic	Jurassic	~186–178 Ma	~8 Myr	No	3a	Caruthers et al. (2013)

				Journal Pre-pr	oof			
OAE1a positive CIE	Volcanic	Isotopic	s Cretaceou	~120.5 Ma	2.7 Myr	Yes* <sup>2</sup> (basal Aptian)	3b	Beil et al. (2020)
OAE2 positive CIE K-Pg impact/	Volcanic	Isotopic	s Cretaceou	~94.35 Ma	~790 kyr	Yes (basal Turonian)	3b	Beil et al. (2020) Molina et al. (2006); Renne
Chicxulub	Asteroid strike	Lithological	S	66.043±0.043 Ma	hours/days	Yes (basal Danian)	1	et al. (2013)
				Phanerozoic – Cenozoic				
Paleocene-Eocene Thermal		Isotopic/bioti						
Maximum (PETM)	Climate	С	Paleogene	~56 Ma	~100–200 kyr	Yes (basal Ypresian)	3b	Zachos et al. (2008)
Azolla Event Eocene-Oligocene transition	Climate	Biotic Isotopic/bioti	Paleogene	~49.5 Ma	~800 kyr	No	3b	Brinkhuis et al. (2006)
(EOT)	Climate	c	Paleogene	~34.44 Ma	790 kyr	Stra 'Gles basal Rupelian	3a	Hutchinson et al. (2021)
Early Oligocene glacial maximum Mid-Miocene Climate Optimum	Climate	Isotopic	Paleogene	~33.65–33.26 Ma	490 kyr	No	3a	Hutchinson et al. (2021)
(MMCO) Mid-Piacenzian Warm Period	Climate	Isotopic	Neogene	~17.0–14.7 Ma	~2.3 Myr	No	3b	Methner et al. (2020)
(mPWP)	Climate	Isotopic	Neogene Quaternar	~3.264–3.025 Ma	~2 0 ky.	No	3b	Dowsett et al. (2013)
Kamikatsura Matuyama–Brunhes directional	Magnetic	Magnetic	y Quaternar	867±2 ka	100s 000s yr	No	2	Channell et al. (2020)
reversal	Magnetic	Magnetic	y Quaternar	772.9±5 1 ka	up to ~2 kyr	Close (basal Chibanian)	2	Head (2021)
Heinrich	Oceanographic	Lithological	y Quaternar	last 540 kyr	100s–1000s yr	No	2	Hodell et al. (2008)
Late Quaternary Extinction	Human/climate	Biotic	y Qu∴t∈ nar	′50 - 7 ka 12.171 ka b2k (89 yr	43 kyr	No	3a	Barnosky (2008)
Vedde Ash	Volcanic	Lithological	∨ C vat⊇rnar	uncertainty) 10.347 ka b2k (114 yr	days/weeks	No	2	Lowe et al. (1999)
Saksunarvatn Ash	Volcanic	Litholo/,icai	Quaternar	uncertainty)	days/weeks	No	2	Lowe et al. (1999)
8.2 ka climate event	Climate Submarine	Isotop ?	y Quaternar	8.236 ka b2k	~400–600 yr	Yes (basal Northgrippian)	2	Walker et al. (2018, 2019)
Storegga slide	slide/tsunami	Lithological	y Quaternar	~8100±250 cal yr BP	hours	No* <sup>3</sup>	2	Haflidason et al. (2005)
4.2 ka climate event	Climate	Isotopic	у	4.250 ka b2k	~200–300 yr	Yes (basal Meghalayan)	2	Walker et al. (2018, 2019)

Event types related to their spatial impact on the Earth System:

Type 1 Event: more or less globally instantaneous, recognizable in the geological record, and clearly changed the functioning of the Earth System beyond the norm of what came before; Type 2 Event: more or less instantaneous and recognizable in the geological record, but did not fundamentally change the Earth System;

Type 3 Episodes: global and truly time-transgressive over many tens of thousands to millions of years and state-shifting (3a) or of lower magnitude with the Earth System configuration resilient to change (3b).

<sup>\*1</sup> But see Shields et al. (2021) on the position of the potential Skourian Period.

<sup>\*&</sup>lt;sup>2</sup> Aptian Stage has not been formalised, but maximum negative basal  $\delta^{13}$ C excursion during the precursor phase of OAE1a is the likely primary marker. \*<sup>3</sup> Note that the Storegga slide occurs within ~50 years of the 8.2 climate event.

3.1 Type 1 phenomena: Globally 'rapid', Earth System modifying events

Termination of Snowball Earth events (e.g., Sturtian and Marinoan glaciations) of the Neoproterozoic (~659 and ~635 Ma): The Sturtian and Marinoan panglacials of the Cryogenian – so-called 'Snowball Earth Events' – have long durations, 58 Myr for the Sturtian and ≥ 5 Myr for the Marinoan, and hence would be consistent with our definition of Type 3a episodes. However, the termination of both are globally rapid (Hoffman et al., 2017) and these abrupt transitions from glacial diamictite to postglacial cap dolostone, modelled to be as short as 1–10 kyr, are better considered events than the prolonged glaciations themselves. The Cryogenian System is currently defined chronometrically as commencing at 720 Ma, but the aim is to replace this with a GSSP guided by the beginning of the Sturtian glaciation (Halverson et al., 2020). The base of the Ediacaran System is associated with the rapid decay of the Marinoan ice sheets, the event marker being the base of the Marinoan cap carbonate above glaciogenic deposits together with a distinctive carbon isotope signal (Knoll et al., 2006).

Cretaceous—Paleogene (K-Pg) impact event (66 Ma): This demarcates the abrupt transition from terrestrial and marine faunas of the Mesozoic Era to the succeeding 'modern' biota of the Cenozoic Era. It marks the fifth, and as yet most recent, global mass extinction event of the Phanerozoic. The K-Pg impact event is uniquely represented by a near-global, par-instantaneous array of event markers and was sufficiently transformative of the Earth fysicine to justify a chronostratigraphical boundary at erathem rank.

Discovery of an iridium anomaly at the extinction le /el p ovided strong evidence of a major asteroid impact (Schulte et al., 2010). Detailed palaeontol gica investigations worldwide at this level, particularly of marine microfossils, indicate ruru at extinction, followed by low-diversity 'survival' assemblages. The iridium anomaly is commo. ' associated with a dark 'Boundary Clay' that has a basal millimetric 'rusty layer' showing the maximum iridium enrichments; both are interpreted as far-flung impact debris. This unit thickens to rard the 200 km-diameter Chicxulub impact crater in Mexico. The timing of the impact is taker to define the age of the Mesozoic-Cenozoic boundary, with all sediments produced by the mport belonging to the base of the Danian Stage (Molina et al., 2006). This applies particularly to site, near the impact crater and even within it (Gulick et al., 2019) where material would have arrived sooner, if only by hours or days, than at the GSSP located in the El Kef section, Tunisia, placed L+ a level marking the initial arrival of impact debris. The K-Pg boundary impact event triggered an array of subsequent events including a mega-tsunami and palaeo-wildfires in the first nours, global cooling from dust in the first years, pioneer vegetation in the first centuries, a carbon cycle perturbation (see Fig. 8a) and an ocean surface acidification event in the first millennia, and a multi-million year episode of biotic diversification (e.g., Kring, 2007; Renne et al., 2013; Henehan et al., 2019). The initial events produced many correlatable stratigraphic signals of variable duration and isochroneity.

3.2 Type 2 phenomena: 'rapid' events with little long-lasting impact on the functioning of the Earth System

Matuyama–Brunhes reversal (772.9  $\pm$  5.4 ka) and the Kamikatsura excursion (867  $\pm$  2 ka) of the Quaternary: Variations in the polarity and intensity of the Earth's magnetic field enable precise palaeomagnetic correlation. The global reach and near-isochronous nature of magnetic variations are recorded in iron-bearing igneous rocks (e.g., lavas), clastic sedimentary deposits (e.g., hemipelagites and lacustrine mudrocks) and ice cores (using the <sup>10</sup>Be proxy), making them potentially important chronostratigraphic markers. Applying the term 'event' to *intervals* of normal or reversed polarity was strongly discouraged by Salvador (1994, p. 73). However, the 'event' persists in palaeomagnetism literature as an informal term to represent phenomena of short

duration, including polarity reversals and brief changes in the direction of the dipole field (Ogg, 2020). The Matuyama–Brunhes reversal is the most recent geomagnetic reversal and serves as the primary guide to the Lower–Middle Pleistocene Subseries boundary (Head et al., 2008). In the Chiba composite section in Japan, which hosts the Chibanian Stage and Middle Pleistocene Subseries GSSP, it has an astronomically dated directional midpoint at 772.9 ± 5.4 ka, with a duration of up to ~2 kyr (Head, 2021; Suganuma et al., 2021). In addition to major reversals, there are many short-lived polarity deviations for which the term *excursion* (~2–5 kyr duration) is usually used. An example is the Kamikatsura excursion, detected in lava flows in Hawaii and sediment cores from the North Atlantic (Channell et al., 2020) and representing a brief event predating the Matuyama–Brunhes reversal by about 94 kyr. However, such short excursions are not always widely documented and are also prone to being affected by diagenesis.

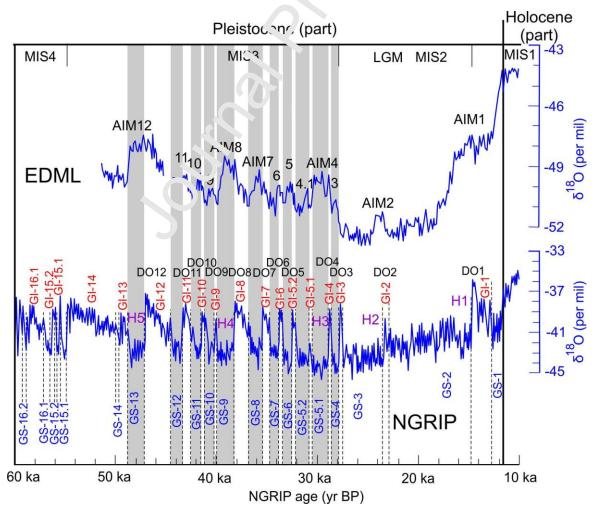
Late Pleistocene Climatic Events (~60–11.7 ka): A refined Upper Pleistocene regional climatic event stratigraphy (Fig. 2) is superimposed upon a hemispheric, protracteu and diachronous postglacial 3°C warming over ~7,000 years from the Pleistocene to Holocene (Clar'. - a.., 2016). For the Last Glacial interval (~18.0–11.5 cal. ka BP), a scheme applicable to the North Ntlantic region was developed by Björck et al. (1998) and Walker et al. (1999) based on a  $\delta^{18}$ O re :oro 'rom the GRIP Greenland ice core. These events represent high-amplitude cold (Greenlan: Staulal, GS) and warmer (Greenland Interstadial, GI) intervals, labelled from the top down as C5-1 (approximately the Younger Dryas cold event), GI-1, GS-2 and GI-2 (Fig. 2), with lower-amplitude sub-(inter)stadials being labelled GI-1a, GS-2b, etc. Based on short-lived events rather than the sharp boundaries separating them (Head, 2019), any diachroneity is considered irrelevant (Björck et 1, 1 98). The scheme is extended in other Greenland ice cores, providing a numbering scheille from GS-1 to GS-26 ranging from 119,140 to 12,896 years before 2000 CE (b2k) (Rasmusr en et al., 2014). Corresponding Dansgaard-Oeschger (D-0) events (Fig. 2), discovered earlier in Greenia ad ice cores, represent decadal-scale warming events within cycles lasting some 1.5 kyr (Dansgaard et al., 1993). Related to D-O events are Heinrich events (Fig. 2), large-scale dispersals of it heigs in the North Atlantic during the collapse of northern hemisphere ice sheets (Heinrich, 1988), vit i deposition of extensive ice-rafted debris forming Heinrich layers, each event likely lasting come decades. Warm events in Antarctica, referred to as Antarctic (oxygen) Isotope Maxin ? (AIII), immediately precede the D–O warm events in Greenland; they are connected through the Alantic Meridional Overturning Circulation, oscillations which provide a bipolar 'seesaw' (Peo a 2t al., 2018) linking the two hemispheres mostly between 25 and 50 ka (Fig. 2).

None of these multiple inter-related events defines a chronostratigraphic boundary: they occur within the Late Pleistocene Subseries (and its equivalent, the un-named 'fourth stage' of the Pleistocene; Head, 2019). But they are important in providing a highly-resolved correlatory framework within this subseries, most directly applicable to northern hemisphere successions, and correspond to the concept of brief and near-synchronous events (Head et al., 2022b, in press).

**Vedde and Saksunarvatn volcanic eruption events of the Quaternary (~12.17 and ~10.34 ka b2k):** These ashes are tephra layers dated in Greenland ice cores at 12,171 years b2k and 10,347 years b2k respectively (Walker et al., 2009). They provide widespread isochronous stratigraphical markers across the North Atlantic region between terrestrial, marine and ice-sheet settings, helping to constrain the timing of Late Pleistocene climatic events (Lowe et al., 1999), and bracket the base of the Holocene Series.

**Holocene Climatic Events (8.2 and 4.2 ka):** The Holocene Series/Epoch was subdivided using climatic events at 8.2 and 4.2 ka, into the Greenlandian, Northgrippian and Meghalayan stages/ages and corresponding Lower/Early, Middle, Upper/Late subseries/subepochs. The "8.2 ka climatic event"

was a brief (~400–600 year) near-global cooling event probably triggered by a catastrophic release from glacial lakes Agassiz and Ojibway into the North Atlantic that disrupted thermohaline circulation (Walker et al., 2018, 2019). The event facilitated global correlation. The GSSP is placed at 1228.67 m depth in the NGRIP1 Greenland ice core, dated at 8,236 years b2k when abrupt cooling is marked by a conspicuous shift to more negative  $\delta^{18}$ O and  $\delta$ D values and by reduced ice-core annual layer thickness and deuterium excess (Walker et al., 2018, 2019). More precisely, the GSSP is placed at a distinct double peak in acidity, most likely representing an eruption from an Icelandic volcano, which serves as the primary marker for the GSSP (Walker et al., 2018). This marker facilitates precise regional correlation and represents a duration of ~2 or 3 years at most (Vinther et al., 2006). The complex hemispheric "4.2 ka climatic event", lasting for two or three centuries, links to aridification in many low- and mid-latitude regions associated with profound human cultural and societal changes, but elsewhere was evident as a wetter climate, and in high northern latitudes as cooling and glacier advance (Walker et al., 2018). The complexity of this event is illustrated by its expression in the Mediterranean, where climatic and environmental changes occurred between 4.3 ka and 3.8 ka, typically but not always associated with more arid conditions t'iat a e sometimes difficult to recognise (Bini et al., 2019). This 'event', at least in the Mediter area, might also represent several important climatic oscillations rather than a single aridification ever t (Bini et al., 2019). The GSSP for the Meghalayan Stage/Age is placed within a brief but significant interval of heavier δ<sup>18</sup>O values at the 7.45 mm depth in a Mawmluh Cave (India) speleothe n re ord, with the boundary taken midway between the onset and intensification of the signal (Walker et al., 2018, 2019; Head, 2019). In both cases, abrupt and short-lived climatic events are use as primary global chronostratigraphic markers for the recognition of these stage/age and subseries, 'ukepoch boundaries.

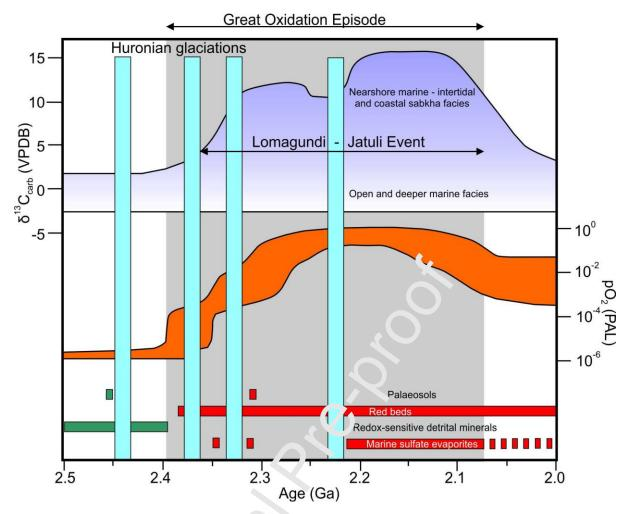


**Fig. 2.** Warm periods in ice cores from EPICA Dronning Maud Land (EDML) Antarctica correlate with cold periods (stadials) (grey bars) in cores from the North Greenland Ice Coring Project (NGRIP) during the last glaciation. NGRIP numbers represent Greenland Stadials (GS-1 through GS-16.2 shown) and Greenland Interstadials (GI-1 through GI-16.1 shown). Heinrich events, which coincide with cold phases of Dansgaard—Oeschger events (DO1 through DO12 events, are numbered H1 through H5. AIM1 through AIM12 are Antarctic Isotope Maxima, representing warm conditions, phased-shifted from Greenland interstadials by about a millennium. Modified from EPICA Community Members (2006, fig. 2 therein).

Storegga slide event of the Holocene (~8,100 yr BP): This submarine slide of ~2400–3200 km³ of sediments, originated on the continental slope west of southern Norway at ~8,100±250 cal. yr BP (Haflidason et al., 2005). It led to major tsunami and flood deposits that extended across the coastlines of the NE Atlantic including the North Sea. This event occurs within the range of the 8.2 ka climatic event, possibly coincidentally, with glacier advance onto the 'helf-break causing rapid loading of hemipelagites and oozes, the main slide being triggered 'J, an Parthquake (Bryn et al., 2003). The Storegga slide and associated tsunami deposits are not 'on' idered a guide for the base of the Northgrippian Stage, though they help determine its level in NE Atlantic coastal successions.

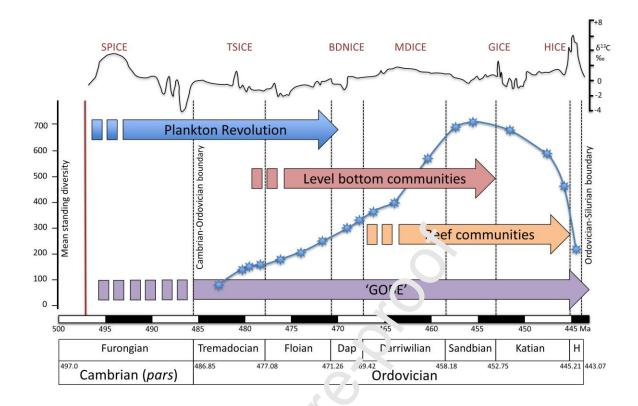
3.3 Type 3a phenomena: 'Episodes' that permanently modify the Earth System Great Oxidation 'Episode' (GOE) of the Proterozoic (~2.5.-2.0 / Ga): The GOE represents the transformational early introduction of free oxygen into t'.e almosphere, a response to the evolution of oxygenic photosynthesis. It has recently been plater a utside of the standard 'event' nomenclature, redefined as the Great Oxidation Foisode (Poulton et al., 2021; Shields et al., 2021). This reflects its complex, transitional character a ver 2000 Myr (Fig. 3), in which detectable atmospheric free oxygen, as shown by proxie, such as the mass-independent fractionation of multiple sulfur isotopes, appeared and disappeared repeatedly after its inception at ~2.4 Ga, before finally becoming permanently established at ~2.22 Ga (Poulton et al., 2021). The stratigraphy within the GOE also reveals four glacial *episoce* at the oldest three Huronian glaciations are global, whereas the youngest has only been recorded in South Africa (Poulton et al., 2021; Bekker, 2022). A positive carbon isotope excursion (pCIE) known as the Lomagundi-Jatuli 'Event', often considered the largest and longest pCIE in Earth history, has been reinterpreted as facies-controlled and regional (Prave et al., 2022) and hence is interpreted here as a Type 3b episode nested within the GOE.

This re-conceptualized 'Fp. odf', like its earlier 'Event' incarnations, is informal and independent of formal chronostratigraphy, which in the Precambrian is still largely founded upon Global Standard Stratigraphic Ages (GSSAs). Nevertheless, briefer episodes which closely coincide in time around 2.45 Ga are being explored as stratigraphic markers for a potential GSSP-based Precambrian chronostratigraphy: as a basis for a potential 'Oxygenian Period' mooted in Van Kranendonk et al. (2012), and the alternative 'Skourian Period' suggested by Shields et al. (2021). These include: the disappearance of large-scale Banded Iron Formation strata from the marine record; the disappearance of oxidizable detrital mineral grains such as pyrite and uraninite from terrestrial sediments; and the first of the global glaciations putatively resulting from oxidative loss of the greenhouse gas methane (Shields et al., 2021; see also Van Kranendonk et al., 2012). Hence, the GOE as an 'Episode' includes numerous distinct briefer episodes which bracket and may come to help formally define the chronostratigraphic boundary between the Archean and Proterozoic eons.



**Fig. 3.** Characterization of the Great O<sub>2</sub> of i. In Episode through a postulated rise in atmospheric pO<sub>2</sub> (PAL: present atmospheric level) and carbonate C isotope ( $\delta^{13}$ C) trends for the Lomagundi-Jatuli 'Event' (from Prave et al., 2022, fig. So therein). Blue vertical bars represent the four glacial episodes. Geological indicators for the redox state of the atmosphere—ocean system are shown: green is broadly reducing (> ~2.4 Ga) and red is oxidizing (from Poulton et al., 2021, fig. 4 therein).

Great Ordovician Biodiver sification 'Episode' (GOBE) (~495–445 Ma): The GOBE, first published as an event by Webby et al. (~004), encompasses at least 30 Myr with a diachronous onset (Fig. 4). However, as Servais and Happer (2018) noted, the concept behind this term is increasingly misunderstood and Servais et al. (2021) questioned whether the GOBE should be considered an event, calling this label a 'simplification'.



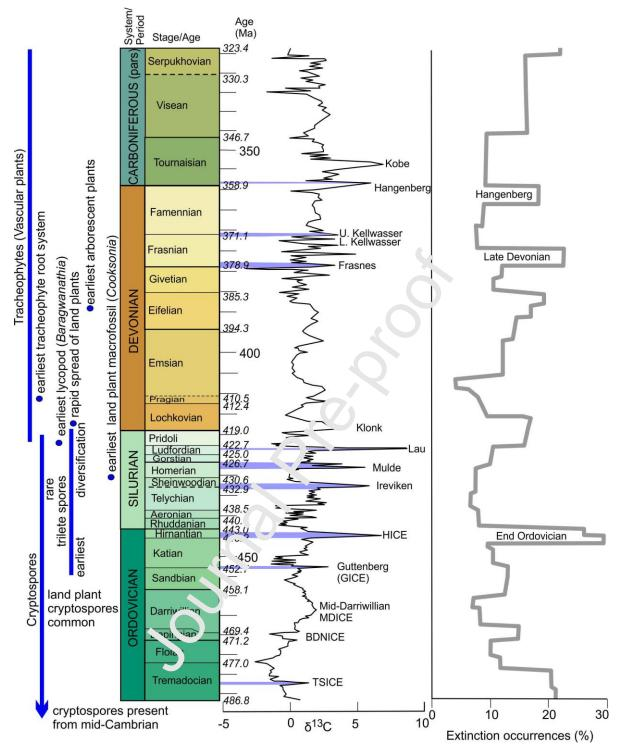
**Fig. 4.** The Great Ordovician Biodiversification Episode shown by a genus-level diversity trend with three distinct phases of evolutionary diversification and the position of key carbon isotopic excursions (CIEs); Steptoean Positive (SPICE), Top (kl) In ackian (TSICE), Basal Dapingian Negative (BDNICE), Middle Darriwilian (MDICE), Guttenher (L) Color and Hirnantian (HICE) carbon isotope excursions (CIEs). Dap—Dapingian; H—Hirnantian. Modified from Servais and Harper (2018, fig. 2 therein). The carbon isotope record  $(\delta^{13}C)$  from the arrine carbonates is composited from curves in Goldman et al. (2020) and Peng et al. (2020).

The GOBE should be considered an extended episode, comprising a complex series of nested biotic episodes of varying magnic ides and temporal and spatial scales. The GOBE comprises successive phases of diversification, including those of marine plankton in the late Cambrian-Early Ordovician, of level-bottom biotas during the Early-Middle Ordovician, and of reef communities during the Middle-Late Ordovician (Fig. 4; Servais and Harper, 2018); each might be considered a diachronous 'episode' in its own right. Several Biotic Immigration Events (BIMEs), including the 'Richmondian Invasion' and 'Boda Event' both of late Katian age (Fig. 4), record large-scale dispersals of taxa between biogeographical areas (Servais and Harper, 2018). These BIMEs are short-lived palaeoceanographic phenomena, although spatially restricted and diachronous, and probably still better termed episodes. Superimposed upon the biodiversification episodes are global carbon isotopic excursions (CIEs), including the Steptoean pCIE (SPICE) (of the late Cambrian), and the Tremadocian CIE (TSICE), Guttenberg CIE (GICE) and Hirnantian CIE (HICE) of the Ordovician, which are more isochronous (Fig. 4, Table 1); the last of these is linked to two extinction pulses (Harper et al., 2014), each pulse effectively representing a Type 1 event. These CIEs can have durations exceeding a million years, more suitably considered episodes, but typically with abrupt onsets more characteristic of events. Although not primary markers, abrupt onsets of CIEs can help characterise

and correlate the chronostratigraphic divisions of the Ordovician, which are formally defined by the appearance of selected marker taxa at the GSSP levels. For instance, the GICE is used as a proxy for the Sandbian–Katian boundary and the onset of the HICE broadly coincides with the Katian–Hirnantian boundary (Fig. 4), each defined by first appearance datums (FADs) of graptolite species (Goldman et al., 2020).

**'Devonian' Land Plant Radiation (~458–340 Ma):** This Devonian 'invasion' of terrestrial plants, which to our knowledge had neither been named nor recognized as an event prior to Gibbard et al. (2021), began in the Early Ordovician with the appearance of desiccation-resistant cryptospores (Fig. 5), probably produced by charophyte ancestors of land plants (Strother and Foster, 2021). It continued with the increased abundance of land plant cryptospores in the Middle Ordovician, the first fossil sporangia of land plants (embryophytes) in the Late Ordovician, the earliest land plant macrofossils in the mid-Silurian, the earliest vascular plant macrofossils in the late Silurian (e.g., Wellman, 2010) and the continued development of larger, more complex, and deeper rooted vascular plants in the Devonian (Pawlik et al., 2020). This came with attendant effects on core, landscapes, terrestrial ecosystems, and climate via sequestration of CO<sub>2</sub> from the atmosphere by increasing biomass and silicate weathering (e.g., Davies and Gibling, 2010; Edwards et al., 2015). This Paleozoic (not just Devonian) development of terrestrial ecosystems was a complex and prolonged process for which the term 'event' is surely a misnomer.

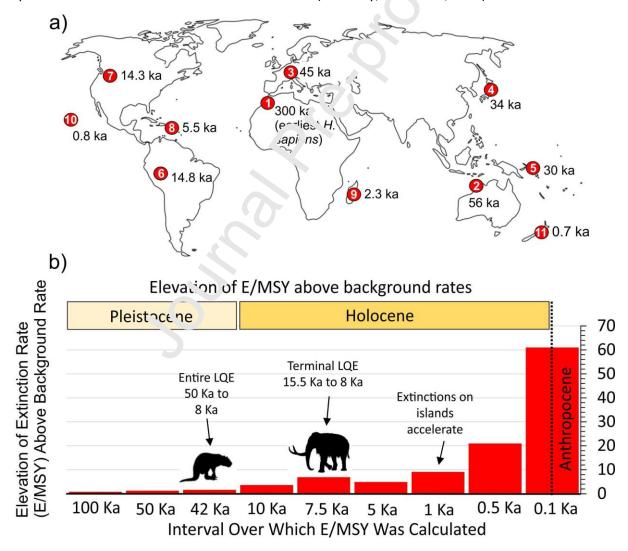
Superimposed on the protracted interval of land plant colonication are many widespread, briefer markers in marine successions (Fig. 5). These include to e Late Ordovician extinction crises and associated carbon isotope excursions (CIEs), including +b.e Hirnantian CIE (HICE), the Silurian Ireviken, Mulde and Lau extinction events, the Devonian Ippor Kellwasser (Frasnian-Famennian) and Hangenberg (end-Famennian) extinction event, and the mid-Tournaisian CIE (TICE) (Table 1), in part consequent on land plant colonization phases (Luhl and Arens, 2020). Like the HICE, the Ireviken, Mulde and Lau are complex episodes. The latter comprises asynchronous Lau conodont and Kozlowskii graptolite events, parts of a stap vise marine extinction episode over some 0.5 Myr that also affected acritarchs, fish and braun pouds. The Lau-Kozlowskii extinctions are associated with progressive expansion of anoxia, both of which preceded the pCIE (Bowman et al., 2019), and the overall extinction is followed by survival and recovery phases. The short-term onsets of such extinctions, embedded within longer duration episodes, are clearly resolved and of high stratigraphic significance. The termination of the Upper Kellwasser Event coincides with the Frasnian-Famennian boundary (Upper Devonian), and is defined biostratigraphically (Becker et al., 2020). Similarly, global reappraisal of the Devonian -Carboniferous boundary recommends focus on the dramatic changes at the Hangenberg Extinction Event, which would require lowering the level of the existing chronostratigraphic boundary (Aretz and Corradini, 2021).



**Fig. 5.** The carbon isotope record ( $\delta^{13}$ C) from marine carbonates, with positive  $\delta^{13}$ C excursions likely reflecting abrupt changes driven by plant evolution (composited from curves in Cramer and Jarvis, 2020). Details of the diversification of land plants are from Davies and Gibling (2010), Edwards et al. (2015) and Strother and Foster (2021). Apparent percentage of marine animal genera becoming extinct during any given time interval (derived from Rohde and Muller, 2005). The extinction curve is approximated against the higher resolution isotopic curve. For CIE abbreviations see Fig. 4.

Late Quaternary Extinction 'Episode' (LQE) (~50–7 ka): This, seemingly a component of the 'Anthropocene Event' of Gibbard et al. (2021), commonly referred to as an event but most closely resembles an 'episode'. It has a highly diachronous onset and eventually comprised the demise of

about half of the world's terrestrial megafauna species, most of them mammals (extinction rates of which are shown in Fig. 6b). Globally it began with accelerated regional extinction of species about 50,000 years ago in Australia, then progressed across the planet diachronously and mostly following the arrival of modern humans in a given area (Koch and Barnosky, 2006; Sandom et al., 2014; Fig. 6). The LQE megafaunal extinctions culminated between ~20,000 and 7,000 years ago in Eurasia and the Americas (Brook and Barnosky, 2012), although mammoths lingered on Wrangel Island (Russia) until ~3700 ka. Species extinction rates then dropped, then rose slowly for a few thousand years before they began to rise as humans colonized islands. By 1500 CE, intensified human pressures dramatically accelerated species extinctions (Fig. 6b) — this time including smaller-bodied species to levels far exceeding those of the Late Pleistocene and Early Holocene (Ceballos et al., 2015; Pimm et al., 2014; Barnosky et al., 2011). Species extinction rates have continued to accelerate from 1900 CE to the present. Even more telling is loss of populations within species: since 1970 CE, 68% of the world's wildlife has been lost (e.g., loss of populations and reduction in population density), which if unchecked presages a significant pulse of species extinctions yet to coline (Ceballos et al., 2020; WWF, 2020). The lasting change in the biosphere was the replacer ient of many wild megafauna species with human bodies and domestic livestock (Barnosky, 2009: Smil, 2011).



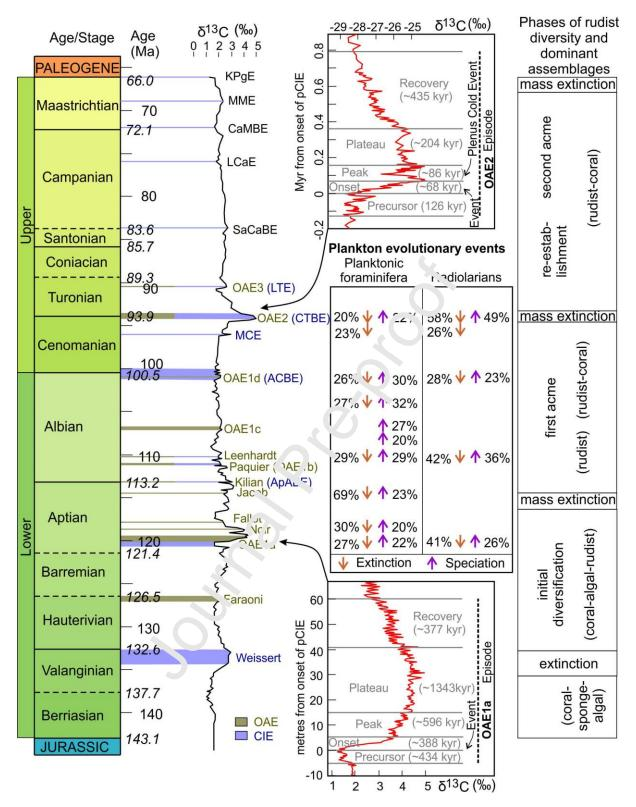
**Fig. 6.** a) Map indicating the timing of the first documented arrival of Homo sapiens, contributing to the diachronous onset of extinction pulses for the LQE; b) The rise in mammal extinction rates since 100 ka. The bars at each labelled time interval indicate the amount the extinction rate was elevated above the average background extinction rate calculated for the time interval. Except for the two

LQE bars indicated by extinct-animal icons, the intervals begin at ~2014 CE and reach back the number of years indicated on the scale. For the LQE rates marked by the animal icons, the 42 ka interval encompasses the entire LQE episode from 50 ka to 8 ka. The 7.5 ka interval encompasses the terminal LQE pulse fuelled mostly (but not entirely) by extinctions in the Americas between ~15.5 to 8 ka. The average background rate was computed for each individual time span, to account for the observation that shorter time spans are likely to show higher average extinctions per million species/year (E/MSYs) (Barnosky et al., 2011). The background E/MSYs so calculated ranged between 1.1 and 2.05 E/MSY. Expressing E/MSY for time intervals shorter than 100 years is problematic so shorter time intervals are not included. Data are from Barnosky et al. (2011) updated with information from Ceballos et al. (2015) for the 500 and 100 year intervals.

3.4 Type 3b phenomena: 'Episodes' without lasting impact on the Earth System Cretaceous Ocean Anoxic Events (OAEs) (~127–94 Ma): Many 'oceanic anoxic events' occurred in the Mesozoic Era, especially the Cretaceous (Fig. 7), generally being Statively short-lived (<1 Myr) and commonly associated with pCIEs. Associated with some of the mg'rest temperatures reconstructed for the Cretaceous Period, OAEs likely relate to volca regenic CO<sub>2</sub> emissions from one or more Large Igneous Provinces. OAEs were initially recognized as sochronous occurrences of black shale in deep-sea drilling cores and at outcrop (Schlanger and Jenkyns, 1976), but are now considered as regional and diachronous expressions of glopal climatic changes and may be more suitably considered episodes. Most Cretaceous OAEs produced no substantive long-term shift in the Earth System, other than high rates of extinctions and radiations of radiolarians, planktonic foraminifera and to a lesser extent calcareous nanno ratar kton at or near OAEs (Leckie et al., 2002), and would thus be consistent with Type 3b episoals.

The most prominent Cretaceous OAEs/CIEs a. an the Early Aptian (OAE1a or Selli Event) and at the Cenomanian–Turonian boundary (OAE2 or Bonarelli Event), associated with episodes of carbonate platform drowning, transient anoxia and viue spread deposition of marine organic matter across most oceans (Sano, 2003; Beil et al., 2020; Foulila et al., 2020; Gale et al., 2020). Both show a consistent pattern (Beil et al., 2020) of a precursor phase with sharp negative carbon isotope excursions (nCIEs), followed by a lapid onset phase, and more protracted peak, plateau and recovery phases (Fig. 7). Furthermore, they include short-term cooling phases possibly related to organic matter sequestration. This include ithe Plenus Cold Event during the OAE2 peak phase, associated with a brief fall in  $\delta^{13}$ C, invision of boreal species into the European Chalk Sea and reoxygenation of bottom water masses (Bellecal., 2020). The protracted and complex nature of the pCIEs is more typical of episodes, within v hich short-term events can be recognised (e.g., the precursor nCIE phase and rapid onset phase and abrupt cooling events), which are essentially Type 2 events not associated with state shifts.

The Aptian Stage has not yet been formalised. However, the maximum negative basal excursion during the precursor phase of OAE1a, coinciding with a major demise of nannoconids (Leckie et al., 2002) that is consistent with a permanent extinction (Type 1) event, will likely be chosen as its primary marker (Gale et al., 2020); this would be some 1 Myr earlier than the traditional base Aptian level. The OAE2 episode spans the Cenomanian—Turonian boundary (Fig. 7) coinciding with a high rate of turnover of calcareous nannofossils (Leckie et al., 2002) and a rudist mass-extinction (Sano, 2003), though these are not used as the primary marker for the Turonian Stage (Bengtson et al., 1996). However, the major carbon-isotope maximum associated with OAE2 occurs 0.5 m above the boundary and helped guide the choice of level (Gale et al., 2020).

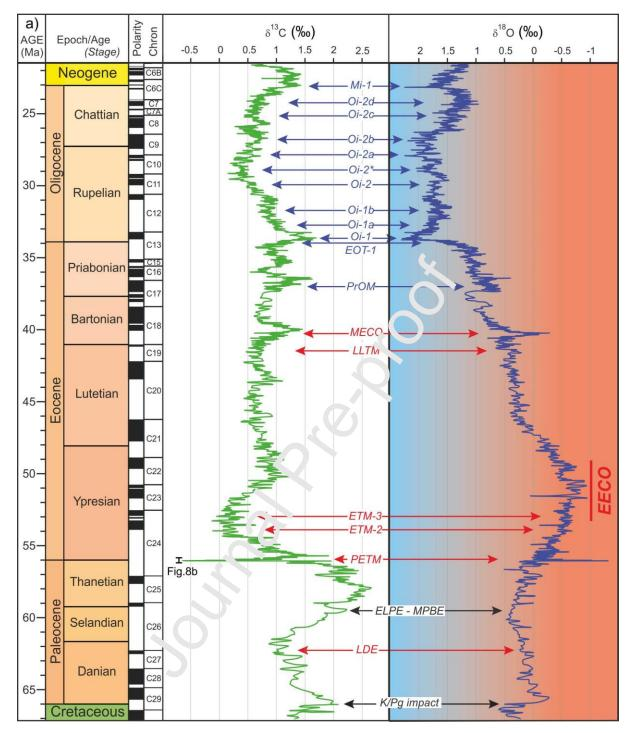


**Fig. 7.** Widespread Cretaceous ocean anoxic events (OAEs) with major named carbon isotope excursions (CIEs) (adapted from Gale et al. (2020) with the  $\delta^{13}$ C curve derived from Cramer and Jarvis (2020, fig. 11.12 therein) and details of pCIE for OAE1a and OAE2 (adapted from Beil et al., 2020). ACBE— Albian—Cenomanian Boundary Event; ApABE— Aptian—Albian Boundary Event; CaMBE— Campanian—Maastrichtian Boundary Event; CTBE— Cenomanian—Turonian Boundary Event; KPgE— Cretaceous—Paleogene Event; LCaE— Late Campanian Event; LTE— Late Turonian Event; MCE— Mid-Cenomanian Event; MME— Mid-Maastrichtian Event; SaCaBE— Santonian—Campanian Boundary

Event. Plankton evolutionary Type 1 events after Leckie et al. (2002), showing percentage of species first appearances (speciation) or disappearances (extinction) through 1 million year increments. Phases of rudist diversity and type 1 extinction events and dominant assemblages of reef-building organisms (in brackets) after Sano (2003).

Superimposed on the pattern of OAEs (Fig. 7) is an overarching 'episode' of mid-Cretaceous rapid radiation and turnover of marine plankton, benthic foraminifera, molluscs and terrestrial plants (Leckie et al., 2002). This may be seen as a state-shift of the biosphere with, in particular, calcareous nannoplankton having their highest diversity and abundance, resulting in the typical chalk facies that spread globally in the Late Cretaceous.

Paleocene–Eocene Thermal Maximum (PETM) (~56 Ma): The Paleogene is marked throughout by numerous isotopic, biotic and climatic warming and cooling events, with the PETM being the most extreme in the context of stable carbon and oxygen isotopes (Fig. 8r). The PETM represents an array of abruptly initiating and almost coincident events, which combine to form a complex Type 3b episode that persisted over 100–200 kyr (Fig. 8b). Studying the bic strategraphy and isotopic composition of deep marine carbonates (Thomas, 1989; Kennetic and stott, 1991) revealed a Benthic Foraminiferal Extinction (BFE) and a negative carbon isotope ax array on (nCIE) concurrent with rapid ocean-warming and globally with a low carbonate interval in the stable deep-marine cores (Zachos et al., 1993) (Fig. 8b). These occurred approximately a million years varied than the 'classical' Paleocene–Eocene boundary recognized palaeontologically in maring such a near Ypres (Belgium) in which global correlation was complicated by miscorrelations, particularly between land and sea, of up to 1.5 Myr (Aubry et al., 2007). The nCIE allowed correlation of these oceanographic events with a rapid turnover in continental mammalian faucia. Shewing that the changes to climate, carbon cycle and biota were global (Koch et al., 1992).



**Fig. 8a.** Paleogene events (reprinted from Speijer et al., 2020 with permission from Elsevier), which includes events associated with the K-Pg and PETM (discussed here), plus many more, such as the: Latest Danian Event (LDE), a globally observed Paleocene warming event that correlates with land mammal fauna transitions; Early Late Paleocene Event (ELPE) or Mid-Paleocene Biotic Event (MPBE); Eocene Thermal Maximum (ETM), part of the Early Eocene Climatic Optimum (EECO); Late Lutetian Thermal Maximum (LLTM); Middle Eocene Climatic Optimum (MECO); Priabonian Oxygen Isotope Maximum event (PrOM); Eocene—Oligocene Transition (EOT1); Oligocene Oxygen Isotopic Maximum (Oi) cooling events; Miocene glaciation (Mi-1). Climatic events shown in red are hyperthermals and those in blue are cooling events/glaciations.

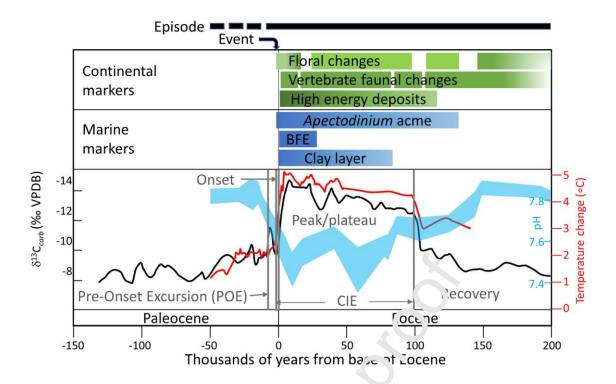


Fig. 8b. Multiple markers showing the effects of the Paleocene–Eocene Thermal Maximum: plant extinction and range changes (Wing and Currano, 2013), mammalian species turnovers (Gingerich, 2006), high-energy fluvial deposits (Schmitz and Pajalte, 2007), increase in abundance of the dinoflagellate Apectodinium (Crouch et al., 1001), benthic foraminiferal extinction (BFE; Thomas, 2003) and deep marine clay deposition (Zachos at al., 2005). Environmental changes included ocean acidification (Penman et al., 2014) and increasing global temperature (Frieling et al., 2019; Zachos et al., 2006) caused by the carbon release and called by the nCIE (van der Meulen et al., 2020). The records are independently calibrated through cyclostratigraphy and registered at the onset of the CIE, just prior to the start of the Eocene, set at 0 in the figure.

The Working Group on the Palex central Eocene boundary determined that the geochemical and biostratigraphic changes associate 1 with the PETM formed a better basis for global correlation than the classical boundary events. They recommended that the chronostratigraphic base of the Eocene (Ypresian Stage) be defined, a GSSP in a section at Dababiya, Egypt (Aubry et al., 2007; Vandenberghe et al., 2012) The GSSP was placed very near the onset of the nCIE, because of the global correlatability of this geologically sudden increase in the proportion of <sup>12</sup>C (Fig. 8a, b). The exact position of the GSSP is at the (locally) more visually apparent base of the Dababiya Quarry Member, which is slightly above the onset of the nCIE (Aubry et al., 2007). The stratotype section also preserves other signals typical of, or unique to, the base of the Eocene, with the onsets of the BFE, characteristic bioevents in calcareous nannofossils and planktonic foraminifera, changes in clay mineral composition and a low-carbonate interval coinciding with the nCIE (Aubry et al., 2007) consistent with an array of events with a nearly common level of initiation.

The source, rate, amount and mechanism for the carbon release that caused the nCIE has been intensely studied and debated (e.g., Dickens et al., 1995; Cramer and Kent, 2005; Moore and Kurtz, 2008; Zeebe et al., 2009; Kender et al., 2021). Recent estimates suggest the nCIE onset (Fig. 8b) had a duration of 3–5 kyr (Zeebe et al., 2014; Bowen et al., 2015). In the millennia immediately before the main nCIE there was at least one smaller carbon release associated with a Pre-Onset Excursion (POE) (Bowen et al., 2015; Robinson and Spivey, 2019; van der Meulen et al., 2020). During the main

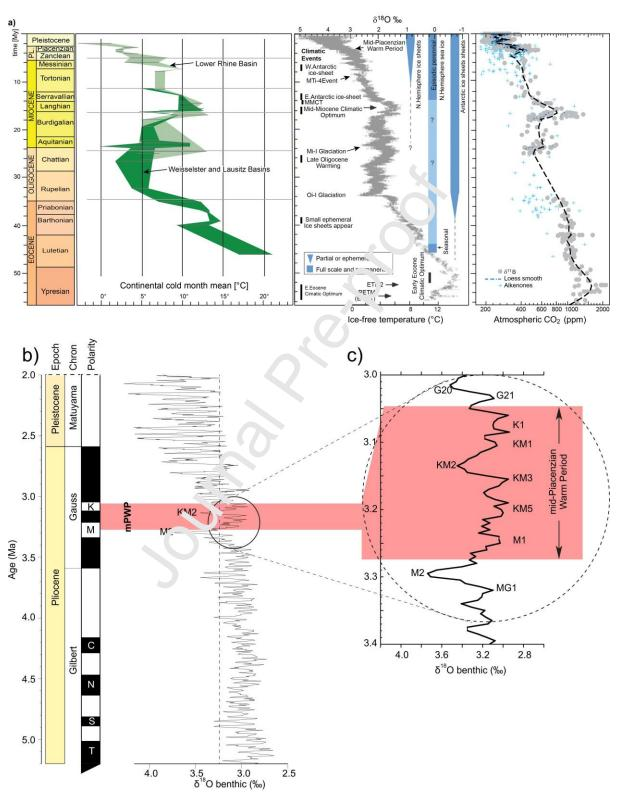
nCIE associated with the PETM carbon isotope composition reached a relatively stable minimum for about 100 kyr (Zeebe et al., 2009; Frieling et al., 2016; Lyons et al., 2019). Many of the changes in physical and chemical systems appear to have persisted throughout the body of the nCIE (Röhl et al., 2007; Murphy et al., 2010). Conditions resembling those in the Late Paleocene returned during a recovery phase, probably through negative feedbacks related to productivity and silicate weathering (Bowen and Zachos, 2010; Penman and Zachos, 2018; Fig. 8b). Although recovery from the PETM varied among Earth System components (e.g., Kelly et al., 2005) the event does not appear to have shifted global climate and carbon cycle to a different state (i.e., a Type 2 event).

The biotic effects of the PETM, however, varied from transient to permanent. The benthic foraminiferal extinction (BFE; Fig. 8b), associated with loss of about 30-50% of species, represents the single, biggest evolutionary event among benthic foraminifera in the Late Cretaceous and Cenozoic (Thomas, 2003; Alegret et al., 2021). Foraminiferal extinctions commenced in the latest Paleocene, some 20–30 kyr before the main BFE and coincident with the onsets of warming and initial negative excursion of  $\delta^{13}$ C, probably driven by ocean acidification (Alegret et al., 2021; Fig. 8b). Some planktonic foraminifera lineages showed rapid evolutionary charge during the PETM, with the appearance of short-ranging 'excursion taxa' (Kelly et al., 1998 Fig. 3b). Rapid evolutionary radiations among calcareous nannoplankton led to long-terr change in their taxonomic composition (Gibbs et al., 2006). Other marine plankton responded with comporary range changes, such as abundance increase of the thermophilic dinoflagellate Apetr Jinium at high latitudes (Crouch et al., 2001; Denison, 2021; Fig. 8b). Intercontinental mammal inigrations also had permanent consequences; mammal orders that appeared in Nc T' i A merica during the PETM still dominate the fauna (Gingerich, 2006). Among terrestrial mamr. Is, transient body size decreases were associated with the stable core of the nCIE (Gingerich, 1.00f, Secord et al., 2012). Plants demonstrate a mix of extinction, reversible intracontinental, and irre 'ersible intercontinental range change (Wing and Currano, 2013). The global biotic changes caused by the PETM were long-lasting or permanent, hence characterising Type 1 events, and contributed to the original motivation for recognizing separate Paleocene and Eocene epochs.

Mid-Miocene Climate Optimum (Mi. \*CO) (~17–14.7 Ma): Also known as the Miocene Climatic Optimum, it is associated with transer global surface temperatures (Fig. 9a), elevated sea temperatures at high latitude. The cuced ice sheet extent in the Antarctic (e.g., Lewis et al., 2008; Shevenell, 2016) and species in igrations and originations (e.g., Böhme, 2003; Kurschner et al., 2008). The cause may have been to pruption of the Columbia River Basalt Group in the Pacific Northwest, occurring mostly between 15.7 and 15.9 Ma, elevating atmospheric pCO<sub>2</sub> levels above 400 ppm (Kasbohm and Schoene, 2018; Fig. 9a). The MMCO occurs against the backdrop of overall Cenozoic cooling (Garzione, 2008) which led to a series of glaciations, commencing with the Oi-1 Glaciation in the Early Oligocene and was followed by the Middle Miocene Climatic Transition (MMCT), when global cooling resumed between 14.7 and 13.8 Ma (Houlbourn et al., 2005; Lewis et al., 2008; Fig. 9a). The MMCO onset, duration and the multifaceted response of the Earth System conforms to an episode, but is clearly transient (and reversible).

Mid-Piacenzian Warm Period (mPWP) (~3.264–3.025 Ma): It was a transient interval of overall warmer climate (Fig. 9a, b) associated with reduced ice sheet extent, warmer surface temperatures and higher sea levels (Dowsett et al., 2013; Burke et al., 2018). The forcing mechanisms of a warmer Pliocene climate may have been elevated levels of atmospheric CO<sub>2</sub> in combination with other factors such as changes in ocean heat transport, different orography, and land cover (Haywood et al., 2016). The mPWP was followed by intensification of the Cenozoic icehouse, especially the Northern Hemisphere glaciation, probably resulting from a combination of closure of low latitude

ocean gateways (Bartoli et al., 2005) and reduced levels of atmospheric  $CO_2$  (Willeit et al., 2015). In terms of its complexity of multiple marine isotope stages (Fig. 9) and the multifaceted response of the Earth System to Pliocene warming, the mPWP represents an episode, but it was clearly transient, in that it was followed by an intensification of icehouse conditions.



**Fig. 9.** (a) Palaeobotanical evidence of several Cenozoic intervals of temperature in continental Europe (left; modified from fig. 3 in Mosbrugger et al., 2005) compares well with global

temperature/sea level estimates from the benthic foraminiferal  $\delta^{18}O$  record of Zachos et al. (2008) (middle) and boron isotope and alkenone-based reconstructions of atmospheric  $CO_2$  (right; modified from fig. 5 in Rea et al., 2021). The Mid-Miocene Climatic Optimum, spanning the latest Burdigalian through Langhian stages/ages and ending with glaciation event Mi-3b, represents the last major reversal in the general cooling trend since the Early Eocene Climatic Optimum, with reconstructed  $pCO_2$  concentrations ~ 800 ppm and mean global surface temperature estimated to be  $5-6^{\circ}C$  warmer than today. PL. Pliocene, MMCT Mid-Miocene Climatic Transition; (b) The mid-Piacenzian Warm Period (mPWP) in relation to the long-term climate evolution of the Late Pliocene. Benthic oxygen isotope stack and timescale of Lisiecki and Raymo (2005): the vertical dashed line shows present-day benthic  $\delta^{18}O$  value. The mPWP is shown by the horizontal shaded grey bar. (c) Details of timescale for the mPWP, and Marine Isotope Stages MG1, M2, M1, KM5, KM3, KM2, KM1, K1, G21and G20 indicating significant temporal climate variation within the warm interval. Figure adapted from Haywood et al. (2016).

# 4. The 'Great Acceleration Event Array (GAE^.)'

Abundant mid-20<sup>th</sup> century planetary-scale markers represent a prefound adjustment to the Earth System in response to rapid and massive increases in human population, energy consumption and greenhouse gas emissions, industrialisation, introduction of nevel technologies and globalization (Syvitski et al., 2020; Head et al., 2021). Together, these Farta System responses were named the 'Great Acceleration' by Steffen et al. (2007), based carratasets that reveal marked post-1950 CE changes in socio-economic factors and biophysical processes as well as environmental and climatic changes (Steffen et al., 2004, 2007, 2015). The shale of the Great Acceleration, seen against the wider context of the human planetary impact throughout the last 12,000 years by Syvitski et al. (2020), emphasizes the profound novelty of the changes experienced since the 1950s, establishing humans as an overwhelming Earth System acree with an abrupt geological expression.

In event stratigraphic terms, the onset of the Anthropocene as conceived at the rank of series/epoch sensu Waters et al. (2016) is not all rigid event, but rather comprises an array of many near-synchronous and individually recurnisable events (some of which have already ended) and their corresponding event markers, driven by overlapping sets of anthropogenic forces and coincident with the Great Acceleration. These forces include such processes as burning fossil fuels, industrial pollution, nuclear device use and testing, agriculture and deforestation, anthropogenic climate change, changes to the sectment budget, creation of new ecotypes, and biotic changes including translocations of non-native biota, expansion in numbers of domesticated species, and increased species extinctions (Table 2). The corresponding event markers are most apparent from around 1950 CE onwards, forming a diverse and ongoing array of clear signals in geological archives (Head et al., 2021). In the context of event stratigraphy this cluster of geological signals focused on the mid-20<sup>th</sup> century is termed here the Great Acceleration Event Array (GAEA). Just as the bolide impact resulted in geological evidence for the K-Pg boundary (see above), the GAEA provides the rationale behind the choice of the mid-20<sup>th</sup> century as the most pragmatic level to place the onset of the Anthropocene Epoch as a chronostratigraphic unit.

The many distinctive stratigraphic markers of the GAEA enable correlation of the Anthropocene within diverse environments across the planet. They can be categorized based upon the nature of their stratigraphic profiles, as follows:

1) Markers for events with pronounced shifts following prolonged episodes of gradual change: Such markers comprise striking inflections following initial slow growth over centuries or

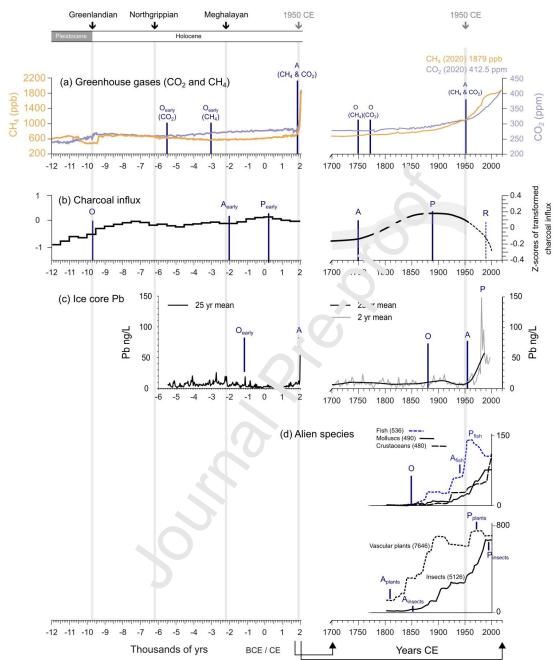
millennia. The protracted precursor phases are episodes analogous to those of the Cretaceous OAEs or the Pre-Onset Excursion of the PETM, and have been used to argue for a long-duration, informal Anthropocene (e.g., Gibbard et al., 2021, 2022). Yet, it is the sharp mid- $20^{th}$  century deflections of these markers, including  $CO_2$  and  $CH_4$  concentrations in ice records, black carbon, and stable lead isotopes, that are the stratigraphic expression of events and that represent the most robust level for stratigraphic correlation (Fig. 10).

- From the mid-20<sup>th</sup> century onwards, atmospheric CO<sub>2</sub> rose in this event some 100 times faster than across the Pleistocene–Holocene transition (Fig. 10a), when astronomical forcing drove the change from glacial to interglacial conditions. In contrast, anthropogenic deforestation, in part tracked by charcoal records (Fig. 10b), may have caused slow reversal from falling interglacial CO<sub>2</sub> concentrations (Ruddiman, 2018; but see Zalasiewicz et al., 2019a), which then rose by 25 ppm from ~8,000 yr BP to ~1750 CE (Fig. 10a) at ~0.003 ppm/yr, that is >600 times more slowly than present rates cf >2 ppm/yr.
- Atmospheric CH<sub>4</sub> concentrations have more than doubled sinc. 1950 CE (Waters et al., 2016; Zalasiewicz et al., 2019a; Head et al., 2021), rising at a rate of 0.5%/yr. This contrasts with the ~100 ppb rise of anthropogenic CH<sub>4</sub> emissions from 5,200 years ago to 1750 CE (Fig. 10a) at a rate of <0.001%/yr, some ~500 times more slowly than during the Anthropocene.
- The rise in Pb concentrations in the 1960s 1980s associated with the gasoline additive tetraethyl lead (Nriagu, 1996; Gałuszka and Wagraich, 2019) forms a prominent event, its stratigraphic expression shaped by subsequent repiu falls following bans on this additive in the late 20<sup>th</sup> century. This overprints more regional or smaller signals from sources such as mining and coal-burning. A 20-fold Pb enrich coult in Greenland snow between the 1750s and mid-1960s (Boutron et al., 1995) and uoder a marked 1950s upturn driven by increased coal burning, seen also in ice core records from Mt. Logan, Yukon (Osterberg et al., 2008; Fig. 10c). A prolonged mining Pb signal initiated with early lead peaks recorded in the Northern Hemisphere from about 3,000 yr Brassociated with Greek, Phoenician and Roman mining (e.g., Wagreich and Draganits, 2018) and has continued into the 20<sup>th</sup> century. Stable Pb isotope ratios may be used to discinguish anthropogenically-derived Pb from natural sources (e.g., Bindler et al., 2001)
- Deforestation, farming and arbanization have increased soil erosion and hence sediment flux over many millennia (Searing and Jones, 2003). The changes since 1950, though, have been dramatic, with a more than 4-fold increase in a planetary sediment load which has become dominated by hemal action; natural/ambient processes now contribute just 6% to the global budget (Syvit) ki et al., 2022). In lakes, a global acceleration in sediment mass accumulation rates since ~1950 CE is linked to human population growth and land-use change (Baud et al., 2021).
- Measured rates of species extinction are now considerably higher than background levels (Barnosky et al., 2011; Pimm et al., 2014; Ceballos et al., 2015; Fig. 6) having increased dramatically since 1900 CE with a conservative estimate of about 543 (Ceballos et al. 2020) vertebrate species becoming extinct. Many terrestrial vertebrate species are now on the brink of extinction with populations smaller than 1,000 individuals (Ceballos et al., 2015, 2020; IUCN, 2021). Current mammal extinction rates are twice or more than those in the 16<sup>th</sup> century, in turn twice that of the megafaunal extinctions of the LQE (Waters et al., 2016; Fig. 6b). The 16<sup>th</sup> century probably posted unusually high extinction rates, certainly compared to previous centuries, due to the sudden expansion of intercontinental shipping and biotic exchange.

**Table 2.** Timing of the markers associated with the GAEA. Recovery taken to be when levels fall below those at onset of abrupt rise. Abbreviations for key event-forming processes (ordered with most important anthropogenic sources first): FFB- Fossil fuel burning, IP- Industrial Pollution from multiple sources, M/S- mining/smelting, NT- Nuclear tests, A/D- Agriculture/Deforestation, CC-Climate change, SE- Species extinctions, ST- Species translocations, and DS-Domesticated species.

Specific event	Key event-	-	proximate timin		Key reference	
markers	forming processes	Onset	Acceleration (start)	Peak	Recovery	[relevant figure]
Carbon dioxide	FFB, IP, A/D	?6000 BCE; 1770	1955	-	-	MacFarling Meure et al. (2006); [Fig. 10a]
Carbon isotope excursion δ <sup>13</sup> C (CO <sub>2</sub> )	FFB	~1750	1955	-	-	Rubino et al. (2013); [Fig. 11a]
Spheroidal carbon- aceous particles (SCP)	FFB	mid-19 <sup>th</sup> century	1950	1970s– 1990s	-	Rose (2015); [Fig. 11b]
Spheroidal alumina-silicates & mullite	FFB	Late 19 <sup>th</sup> century	1940–50	1970s– 1990s		mieja-Król et al. (2019)
Black carbon soot	FFB, A/D, IP	1850	1945–55	-		Novakov et al. (2003); Bond et al. (2007); [Fig. 11b]
High Molecular Weight polyaromatic	FFB, IP, M/S, A/D			1940s- 1980s	<b>9</b>	Bigus et al. (2014)
hydrocarbons	FFB, IP	1900	1934	9-5	2000	Sigl of al. (2015): [Eig. 11a]
Sulfur Lead	M/S, IP, FFB	1000 1000 BCE; 1880	1950	9 5 1901 - 96	-	Sigl et al. (2015); [Fig. 11c] Osterberg et al. (2008); [Fig. 10c]
Copper	M/S, IP, FFB, A/D	500 BCE; 1770	mid-1960s	1960s- 1980s	1990s	Hong et al. (1996); Gałuszka and Wagreich (2019)
Zinc	M/S, IP, FFB	1805	19 20° 780s	1990s	-	Candelone and Hong (1995); Gałuszka and Wagreich (2019)
Mercury	M/S, FFB, IP	1550	1გ. ე; 1950	1970	-	Hylander and Meili (2002)
Polychlorinated biphenyls (PCBs)	IP	1929		1960s– 1970s	1990	Gałuszka et al. (2020); Fig. 11c]
Microplastics	IP	Early 1957s	Early 1960s	-	-	Zalasiewicz et al. (2019c)
Radiocarbon	NT	15.75	1955	1964– 66	2020	Hua et al. (2021); [Fig. 12a]
Plutonium	NT	1945	1952–53	1963– 64	1972	Koide et al. (1977); [Fig. 12a]
lodine ( <sup>129</sup> I)	NT	1945	1952–55	1963– 64; 1986	-	Bautista et al. (2016); [Fig. 12a]
Nitrates	A/D	1903	1960	1990	-	Mayewski et al. (1990)
Nitrogen isotope excursion	A/D	1875	~1950	1970– 2000	-	Hastings et al. (2009); [Fig. 11d]
Methane	A/D, FFB	3000 BCE ~1750	1850; 1955	-	-	Meinshausen et al. (2017); [Fig.10a]
Organochlorine pesticides (e.g. DDT)	A/D	1945–50	1950	1960s– 1990s	-	Li and McDonald (2005); Gałuszka an Rose (2019); [Fig. 11b]
Black carbon char or charcoal	A/D	9700 BCE	2000 BCE; 1750 CE	200 CE; 1890	?1990	Power et al (2008); Han et al. (2017); [Fig. 10b]
Oxygen isotope excursion	CC	1850	1979	-	-	Masson-Delmotte et al. (2015)
Large mammals	SE	48ka- 8ka BCE	1540; 1900	-	-	Williams et al. (2022)

Vascular plants	ST		1810	1970s	-	
Vertebrates	ST	1850	1950	-	-	Seebens et al. (2017); [Fig. 10d]
Invertebrates	ST	1850	1960–75	-	-	
Domesticates	DS		1950	-	-	https://ourworldindata.org/meat-
						and-seafood-production-consumption

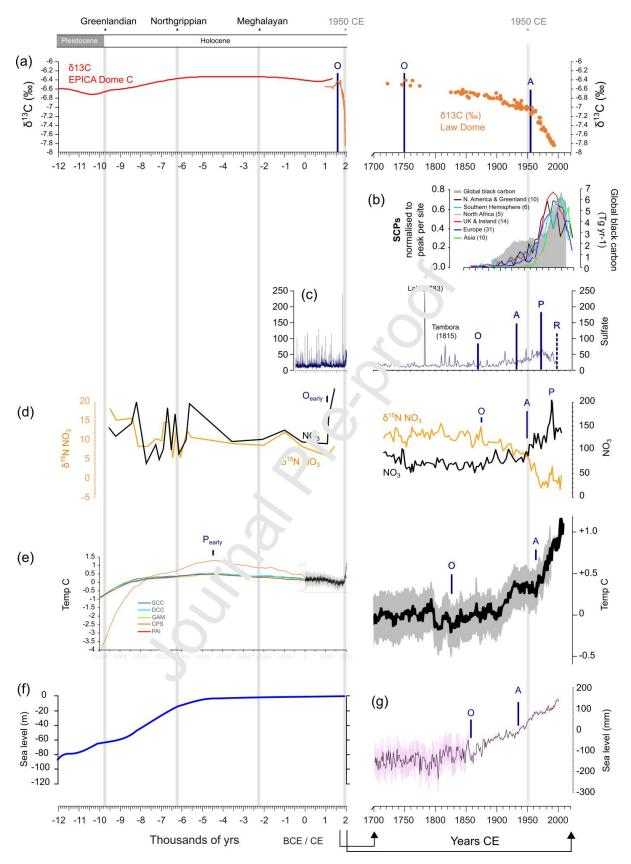


**Fig. 10.** Geological timelines of key GAEA (mid- $20^{th}$  century) events using empirical data to show the true scale and timing of different environmental changes. a)  $CO_2$  and  $CH_4$  data from Antarctic ice cores and atmospheric measurements from https://ourworldindata.org/atmospheric-concentrations and https://www.epa.gov/climate-indicators/climate-change-indicators-atmospheric-concentrations-greenhouse-gases respectively; b) charcoal influx (proxy for biomass combustion) data from (left panel) Power et al. (2008) and (right panel) Marlon et al. (2008); c) ice core Pb record from Mount Logan, Yukon (Osterberg et al., 2008); d) timing of first alien species introductions for all plants, fish, insects, crustaceans and molluscs, i.e., species likely to leave a stratigraphic record (from

Seebens et al., 2017). O – Onset; A – Acceleration/marked shift (and level of the event); P – Peak; R – Recovery.

- Seebens et al. (2017) report vascular plant neobiota (species translocations) peaking sharply at ~700–800 species/5 years in the late 20<sup>th</sup> century, following low introduction rates between ~1500 and 1800 CE, despite these centuries certainly posting higher rates of intercontinental biotic exchange than evident in previous millennia. Most vertebrates (except mammals) and all invertebrates show a marked 1950s upwards inflection in first records of introduction (Fig. 10d). Previous to 1800, for many millennia, species introductions and invasions had shown only gradual increase (Gibbard et al., 2021).
- 2) Markers of events with prominent mid-20<sup>th</sup> century inflection, following inception during the Industrial Revolution: These include changes in stable carbon isotope ratios, fly-ash particles, black carbon soot and polycyclic aromatic hydrocarbons (PAHs) multite, sulfur and stable sulfur isotopes, nitrates and nitrogen isotopes, and associated rise on global temperatures and sea levels. These event markers are effectively isochronous and related to fossil-fuel burning and industrial agriculture (Fig. 11).
  - Fossil fuels are depleted in <sup>13</sup>C and lack <sup>14</sup>C, hence <sup>15</sup>Cossi fuel combustion is diluting their proportions relative to <sup>12</sup>C in atmospheric CO<sub>2</sub>, let ding to an apparent ageing of the atmosphere since the early 20<sup>th</sup> century (Suc s 1955). This 'Suess effect' is observed as a marked inflection event in the rate of decline in 5<sup>13</sup>C about 1955 CE following more gradual decline from ~1750 CE (Rubino et al., 2013). The ~2‰ change in ice core carbon isotopes since pre-industrial time (Fig. 11a) is correparable to shifts observed on geological time scales (see discussion), yet occurred in a dramatically shorter time. It contrasts with a slow Early Holocene trend towards isotopically in eavier carbon of <0.5‰ over ~4 kyr. This Suess effect will continue as long as fossil carbon is combusted (Graven, 2015; Graven et al., 2020). Carbon isotope recovery with a chimate mitigation may take at least 1,000 years under high mitigation scenarios (Solonion et al., 2009).
  - Spheroidal carbonaceou, fly sh particles (SCPs) are microscopic signatures of high-temperature coal (or o.") combustion. They show an event marked by a global abundance upturn around 1950 CE, with peak signals ranging regionally from the 1970s to 1990s, with the subsequent in troduction of particle-arrestor technology and increased usage of different energy sources resulting in a rapid drop in concentrations (Rose, 2015; Fig. 11b). SCPs first appeared in western Europe in the mid-19<sup>th</sup> century, appearing elsewhere at later dates.
  - Mullite is a pure aluminosilicate (Al<sub>6</sub>Si<sub>2</sub>O<sub>13</sub>) formed by the transformation of coal-hosting kaolinite, feldspars and other aluminosilicates and is commonly present (<1–59%) in fly ash worldwide (Smieja-Król et al., 2019). Mullite appearance is associated with high-temperature (>1100°C) combustion in early coal-fired power plants, initially from late 19<sup>th</sup> century sites near industrial centres. A clear 1950s–1960s event can be established with a boundary between mullite absence and presence in stratigraphic sections on every continent, even at remote sites (Fiałkiewicz-Kozieł et al., 2016, 2022).
  - Black carbon soot forms as a high-temperature condensate of fossil-fuel burning, especially from motor vehicle emissions. It consequently showed marked upturns ~1950 CE and then ~1970 CE following initial late 19<sup>th</sup> century increases (Novakov et al., 2003; Bond et al., 2007; Fig. 11b). PAHs are produced from any organic combustion, so have some natural congeners from forest fires etc. More specifically, high molecular weight PAHs sourced from burning

- fossil fuel have been produced since human coal-burning began, but show peak abundance in the 1940s 1980s (Bigus et al., 2014).
- Non-sea-salt-sulfur abundance in Greenland ice cores show a prominent marked upturn in values commencing in the mid-1930s and peaking in 1975 CE, since recovering to pre-1900 CE levels (Sigl et al., 2015; Fig. 11c). Initial increases from ~1900 CE followed 900 years of near-constant background values apart from volcanic-eruption-induced peaks. Progressively lower  $\delta^{34}$ S values between the 1860s and 1970s are consistent with increasing industrial sulfur emissions.
- Industrially derived nitrogen is depleted in <sup>15</sup>N, with N isotope ratios in both lake sediments and ice cores showing the main inflection event at ~1950 CE following initial downturns from ~1875 CE (Hastings et al., 2009; Holtgrieve et al., 2011). Nitrate concentrations in Greenland ice (Fig. 11d) show a similar marked 1950s–1960s upturn and a peak in the late 20<sup>th</sup> century following an initial rise from ~1890 to ~1903 CE (Mayewski e° al., 1990; Hastings et al., 2009).

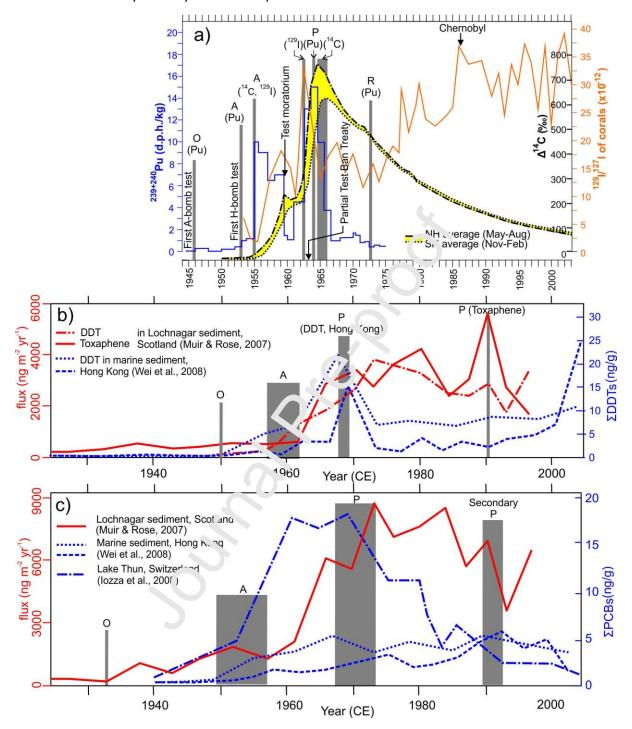


**Fig. 11.** Geological timelines of key GAEA (mid-20<sup>th</sup> century) events that largely initiated during the Industrial Revolution. a) ice core  $\delta^{13}$ C records from Greenland (Greenland Ice Core Project [GRIP], Summit) and Antarctic (European Project for Ice Coring in Antarctica [EPICA] Dome C, Law Dome) and modern instrumental data from Rubino et al. (2013); b) regional variations in spheroidal

carbonaceous particle abundance normalized to the peak value in each lake core (derived from Rose, 2015) and global black carbon from annual fossil fuel consumption data (Novakov et al., 2003), as reproduced by Waters et al., 2016); c) non-sea-salt sulfur record from Greenland ice core with prominent peaks related to volcanic eruption events (Sigl et al., 2015 supplementary data); d) ice core nitrate and  $\delta^{15}$ N data from Summit, Greenland (adapted from Head et al., 2021); e) global mean surface temperature from the Temperature 12k database using different reconstruction methods (Kaufman et al., 2020); f) Holocene global mean sea-level change relative to present day (modified from Clark et al., 2016) and g) modern sea-level curve (modified from Church et al., 2013 fig. 13.3e therein). O – Onset; A – Acceleration/marked shift (and level of the event); P – Peak; R – Recovery.

- Global mean surface temperatures have shown a rapid rise of 1.0°C from 1975 to 2020 CE, at 0.02°C/yr (Sippel et al., 2021), almost an order of magnitude faster than occurred at the Holocene onset. This contrasts with global cooling, driven by declining insolation, which characterized temperate and polar regions over the last 7,000 years (Clark et al., 2016; Kaufman et al., 2020; Fig. 11e).
- The rate of global sea-level rise has been increasing sinc. 1970 CE (IPCC, 2021). This follows ~7,000 years of approximate stability, with the last 3,000 vers showing stability to within 0.1 m (Onac et al., 2022), sea level starting to rise from the mid-19<sup>th</sup> century (Fig. 11f). Heat has been gradually penetrating to progressively greater depths since about 1950 CE with rapid acceleration in ocean warming throughout the water column since 1990 CE (Bagnell and DeVries, 2021). Over the next 2,000 years, global sea level is predicted to rise from 2–3 m to 19–22 m under differing warming scenarios and will continue to rise over subsequent millennia (IPCC, 2021).
- Greenland and Antarctica have both is about 5 Gt of ice at slowly increasing rates since 1980 CE (Mouginot et al., 2019; King et al., 2020), with ice losses set to continue whether warming continues or stabilizes at 1.7 to 2.0°C above pre-industrial levels. An equally strong signal of Arctic sea-ice melt beg in in 1978 CE. This continuing Arctic trend represents a significant change in climate at a significant change in climate at the since the removal of sea ice both decreases albedo and puts more heat into the ocean, thus affecting ocean circulation at larger scales.
- 3) Markers of events that commenced abruptly in the mid-20<sup>th</sup> century and lasted decades: This category includes radio nuclide signals dispersed in the atmosphere through testing of nuclear devices, persistent organic memicals such as pesticides and pharmaceutical and manufacturing compounds (e.g., polych prinated biphenyls PCBs). These are markers of brief events which, though regional to global in extent, provide useful tools for very high-resolution correlation (Fig. 12).
  - Fallout radionuclides from above-ground nuclear detonations provide a sharp bomb-spike (Fig. 12a). Plutonium isotopes and iodine-129 (129 I) show localised inception in 1945 CE near to early atomic detonations, a global signal commencing during 1952–1953 CE and peaking in 1963–1964 CE associated with large thermonuclear detonations (Koide et al., 1977; Bautista et al., 2016). Plutonium, exceedingly rare in nature, shows a rapid reduction in most environmental archives following cessation of the main phase of above-ground testing (with the exception of areas impacted by discharges from nuclear fuel reprocessing complexes, where discharge "pulses" provide useful local chronological markers relating to specific emission events). In contrast, 129 I shows a secondary peak associated with the Chernobyl accident in 1986 CE. Radiocarbon inventories doubled in response to the nuclear detonations but, with the large reservoir of natural 14C, a clear upturn in that signal both

commenced and peaked later, in 1955 CE and 1964–1966 CE, respectively (Hua et al., 2021), and has only recently returned to pre-1945 CE levels.



**Fig. 12.** Geological timelines of key GAEA events that initiated during the mid- $20^{th}$  century. a) radionuclides associated with fallout from above-ground nuclear detonations, including for  $^{239+240}$ Pu (Koide et al., 1977),  $^{14}$ C (Hua et al., 2021) and  $^{129}$ I (Bautista et al., 2016); b) organochlorine pesticides DDT and toxaphene; and c) polychlorinated biphenyls. O – Onset; A – Acceleration/marked shift (and level of the event); P – Peak; R – Recovery.

 Persistent organochlorine pesticides were first commercially manufactured in the 1940s, showed a marked upturn in emissions in 1950 CE, clearly seen in the sedimentary record

- (e.g., Muir and Rose, 2007; lozza et al., 2008; Wei et al., 2008), and peaked in the 1960s–1990s. Although emissions have subsequently declined (Li and Macdonald, 2005), environmental signals have been slow to fall to pre-1950 CE levels (Fig. 12b).
- PCBs were first used in 1929 with peak environmental concentrations in the 1960s–1970s (Gałuszka et al., 2020), corresponding with production trends (Bigus et al., 2014). PCBs subsequently were banned across many developed countries in the 1970s and 1980s, leading to a rapid decrease in abundance.
- Plastics production has increased rapidly since the 1950s. Primary microplastics (e.g., synthetic textile fibres) and secondary microplastics (degradation products of macroplastics) have become ubiquitous in Anthropocene seabed, coastal and lake sediments and are even found in ice sheets (Leinfelder and Ivar do Sul, 2019; Zalasiewicz et al., 2019c). Even if emissions are successfully controlled, the large plastic reservoirs in the oceans (Pabortsava and Lampitt, 2020), together with release from legacy repositories such as eroding coastal landfill sites, will ensure their presence within the water column and deposition to the ocean floor for many centuries to come.
- 4) Markers of events that reflect a long-lasting system charge to time interval wholly distinct from its precursors: This includes the formation of a lower hiodiversity planet with loss of faunal, fungal, floral and microbial species and homogenization through intended or accidental transfer of organisms globally, accentuated by the biotic effects on transitioning to a climate hotter than in Quaternary peak warmth (Steffen et al., 2018). This has already irreversibly reset the nature and trajectory of Earth's biosphere (Williams et al., 2016, 2022), and hence of Earth's biostratigraphical record. Another unprecaunited shift in planetary state is the emergence of the technosphere, which has left a pronounce dund unique stratigraphic signature (Haff, 2014, 2019). Its future is uncertain, but its influence lies behind most of the Anthropocene events that signal irreversible change to the Earth System. These processes are part of a Type 3a episode with prolonged historical precursors (degrate dispreviously), but the rapidity, magnitude and novelty of change in the mid-20<sup>th</sup> century is considered with Type 1 and 2 events. Other effects becoming apparent, and which are likely to impose long-lasting change (e.g., Tittensor et al., 2021), include:
  - Thermal stress from rising temperatures is causing poleward range shifts of individual species and expansions of warm-adapted communities on all continents and most of the oceans, and severe range contractions of range-restricted species, leading to extinctions (Parmesan, 2002) Figure strong species ranges in the oceans have dramatically shifted in response to anthrologenic warming (Bryndum-Buchholz et al., 2020a; Jonkers et al., 2019). Fish and tropical coral species have also shifted their distributions, while some species have been lost to marine heat waves with more tolerant taxa forming novel ecosystems (Pandolfi, 2015; Bryndum-Buchholz et al., 2020b; Logan et al., 2021; Yamano et al., 2011). Terrestrial ecosystems have also shown substantial shifts (Loarie et al., 2009; Burrows et al., 2011).
  - Addition of CO<sub>2</sub> to the atmosphere, leading over time to the storage of more CO<sub>2</sub> in the deep ocean, is creating an ocean acidification event likely to last as long as the elevated CO<sub>2</sub> persists. This event will leave a long-term stratigraphic signal via rise in the Carbonate Compensation Depth (CCD) as deep-ocean carbonates progressively dissolve.

#### 5. Discussion

The International Stratigraphic Guide clearly distinguishes geological events and episodes as two distinct concepts (Salvador, 1994, p. 73 and p. 117, respectively). In much geoscientific literature, though, the clarity in distinction between abrupt isochronous events and long diachronous episodes

is blurred or lost, in large part as these are informal terms lacking the rigorous definition of formal chronostratigraphic units. There is also a common misconception (e.g., Edgeworth et al., 2019, p. 338) that "...evidence that appears highly diachronous viewed close up will appear near-synchronous when viewed from millions of years away". In reality, there is no simple dissolving of stratigraphical resolution with time. Many of the examples cited in this study show exceptional time-resolution even in the deep geological past (e.g., Gulick et al., 2019) that allow discrimination of isochronous events from diachronous episodes.

Our review of the extraordinary range and diversity of published deep-time 'events' demonstrates that following existing international stratigraphical guidance can enable more precise and effective geological analysis. We reiterate the distinction between 'events' and 'episodes' and recognise two, albeit intergradational, event categories, those with local and/or temporary effects and those with global, transformative effects.

Deep-time geological events, moreover, provide useful analogues to not investigate the Anthropocene as a chronostratigraphic unit. We show that conflic ingo otions of the Anthropocene may be resolved by distinguishing a long-duration, highly diachronous Anthropogenic Modification Episode (AME) from a globally isochronous array of events (the mid 20<sup>th</sup> century Great Acceleration Event Array or GAEA), markers of which locate the base of an inthropocene chronostratigraphic unit. The contrast between, and complementarity of, the AML and GAEA helps visualize the scale and tempo of human impacts on the Earth System.

# 5.1 Deep-time event stratigraphy as a guide for the Anthropocene Deep-time Type 1 Events compared with the Creat Acceleration Event Array (GAEA)

The abrupt onsets or terminations of the maje. Proterozoic panglaciations are well marked events that provide effective guides for approved (Ediacaran) and proposed (Cryogenian) system boundaries. Both were rapid and massive state shifts as climate thresholds were crossed, in striking 'Snowball Earth' events that have so fair of been repeated in the Phanerozoic.

The end-Cretaceous bolide impact, and resulting mass extinction, is the ultimate example of an isochronous event used to define a major chronostratigraphic boundary. Marked by a GSSP at the lowest stratigraphic signal of mete critic debris, the K/Pg boundary was expressly defined at the moment of impact of the anemoral (Molina et al., 2006). This event is closely, but not perfectly, analogous to the signal associated with the above-ground testing of nuclear devices in the mid-20<sup>th</sup> century (Zalasiewicz et al., 2019b), where fallout radioisotopes are a potential primary guide for the base of the Anthropocene. The modern event differs in that the first nuclear detonations, in 1945 CE, led to regionally, not globally, detectable fallout. Although suggested as a GSSA boundary by Zalasiewicz et al. (2015), the global fallout from the later thermonuclear tests beginning in 1952 CE should provide a more effective and acceptable GSSP-based alternative (Waters et al., 2016); as a modification, the beginning of the calendar year identified (Head, 2019) might be adopted for closest integration with historical records.

#### Type 2 Events as analogues of anthropogenic markers

Type 2 events provide highly resolved correlation of individual beds across basins (e.g., tsunami deposits), across diverse environments (e.g., ash fall deposits), as regional climatic events (e.g., in the Pleistocene and Holocene), or by global palaeomagnetic reversals (e.g., Matuyama—Brunhes reversal). Note that whilst large volcanic eruptions and even super-eruptions (e.g. Toba at 74 ka) are events, large igneous provinces are sustained successions of eruptions contributing to significant climate change (e.g., the Siberian Traps implicated in the end-Permian extinction (Table 1)) and

hence represent episodes. In the Holocene, geochemical markers such as lead, copper, mercury and zinc are dispersed only locally to regionally in response to mining activity and metal processing and have different acmes in different parts of the world. Then, the upturn of burning of fossil fuels in the  $20^{th}$  century led to widespread aerial transport of these metals as particulates, which consequently become an important marker of the GAEA (Table 2). The radionuclide bomb-spike provides a similar, yet more isochronous and shorter-lived marker, with more precise correlatory value than the palaeomagnetic reversal that forms the primary guide for the Chibanian Stage and Middle Pleistocene Subseries; in neither case is there a resulting radical change to the Earth System.

#### Type 3 'Episodes' as analogues of the Anthropogenic Modification Episode (AME)

At one end of the spectrum, the Great Oxidation Episode (GOE), the Great Ordovician Biodiversification Episode (GOBE), the Paleozoic Land Plant Radiation, represent protracted, complex, time-transgressive biological and chemical modifications of the planet over tens of millions of years. Although shorter in duration, Cretaceous Anoxic Oceanic Events (AOEs) and the Late Quaternary Extinction Episode (LQE), show similar multiple phases of evolution. All of these are not consistent with event stratigraphy in the sense of Ager (1973), Sundour (1994, p. 117) and common usage especially for the Quaternary (Head et al., 2022a, in prosely Buther, they are best viewed as episodes sensu NASCN (2005). Examined more closely, these expisodes may include near-isochronous events, some regional and some global, and some used of movited as guides for chronostratigraphic subdivision. The GOE, for instance, includes seemingly isochemous global events (Fig. 3) suggested as primary guides for potential revision of GTS units (as include et al., 2021). These include the radiation of oxide and hydroxide minerals, doubling terrest in the calculation of oxide and hydroxide minerals, doubling terrest in the calculation of a species to about 4,000 (Hazen et al., 2008), which is analogous to the sudden formation of oxide anthropogenic chemicals, most since the 1950s (Hazen et al., 2017).

The GOBE is similarly a complex episodet at includes regional Biotic Immigration Events (BIMEs), still diachronous but more short-lived. There are analogous to human-induced regional biotic immigrations that form the basis for the Santarosean and Saintaugustinean North American Land Mammal Ages beginning ~14 ka ago and in the mid-16<sup>th</sup> century, respectively (Barnosky et al., 2014; Fig. 6b). The global carbon isotopic excursion (CIE) events present within the GOBE are apparently isochronous (Fig. 4), acting accusacial guides for the recognition of (palaeontologically defined) stages. CIEs may individually show complex temporal patterns (e.g., Harper et al., 2014 on the Hirnantian HICE) but cominantly include clear perturbations (typically rapid onsets) that have comparable stratigraphical utility to the Anthropocene nCIE with its sharp inflection ~1955 CE (Table 2, Fig. 11a).

The late Paleozoic Land Plant Radiation episode includes short-term global events such as chronostratigraphically significant CIEs and extinctions (Fig. 5). The proposal to define the Devonian—Carboniferous boundary using the dramatic changes associated with the Hangenberg Event (Aretz and Corradini, 2021) is comparable to the suggested use of the bomb spike onset as a global marker for the base of the Anthropocene. In both cases correlatory value is enhanced because of the approximate synchroneity with other stratally-recorded changes to the Earth System (Table 2).

Ocean Anoxic Events (OAEs), commonly associated with carbon isotopic excursions (CIEs), are widely used in global stratigraphic correlation, including some with formal chronostratigraphic expression (Fig. 7). Prominent among these is the sharp basal nCIE of the precursor phase of OAE1a, which is proposed as the primary marker for the Aptian Stage, and the OAE2 isotopic peak, proposed as a secondary marker for the Cenomanian–Turonian Stage boundary. OAE1a and OAE2 are prolonged

episodes (~1 Myr), but with CIEs that display clear onset, peak, plateau and recovery phases. This is comparable to the distinct phases of many of the event markers comprising the GAEA (Table 2), including to the sharp mid- $20^{th}$  century deflection in  $\delta^{13}$ C values caused by fossil-fuel burning. Profound changes to biodiversity during OAE1a and OAE2 overall are consistent with Type 1 events, but although ocean-atmosphere components of the Earth System were perturbed, they eventually rebounded and recovered and hence are consistent with Type 2 events.

The Paleocene-Eocene Thermal Maximum Event (PETM) has been closely studied as an example of a brief, pronounced warming of the Earth System, and is a close analogue of a chronostratigraphic Anthropocene (Zalasiewicz et al., 2019b); both are marked by sudden negative carbon isotopic shifts (Figs. 8 and 11a) and associated global warming and ocean acidification. The Paleocene-Eocene boundary was the first Phanerozoic GSSP to be defined by chemostratigraphy. Based on the onset of the prominent nCIE, a Type 2 event, precise correlation between terrestrial and marine strata has permitted studies at high temporal resolution (e.g., Miller and Wrigi. 2017). The PETM and Anthropocene events differ in scale and speed. The PETM approximately doubled atmospheric CO<sub>2</sub>, raising global mean surface temperature by 4-8°C and sea level by ~15 m, acidified the oceans (Zachos et al., 2005, 2006; Zeebe et al., 2009, 2016) and led to zeog aphically heterogeneous changes in precipitation (Schmitz and Pujalte, 2007; Carmich el et al., 2018; Rush et al., 2021). In comparison, since 1950 CE anthropogenic release of carbonic as caused a ~45% rise in atmospheric CO<sub>2</sub> (Friedlingstein et al., 2020). The total amount of carbo and ded to the atmosphere over the last 70 years is not as large as in the PETM, but the rate of carbon release is an order of magnitude faster (Zeebe et al., 2016), and the global mean surface te nijel ature rise of ~1°C and sea-level rise by 0.15 m are far from having equilibrated with Earth's new radiation balance (IPCC, 2021).

Some of the ground-to-air carbon transfer  $s_1$  and  $s_2$  of the Anthropocene are highly distinctive compared to the PETM. Contemporary ine-sheets still directly preserve the increased  $CO_2$  and  $CH_4$  atmospheric contents (Fig. 10a) — such records are not available for the Eocene— while the nCIE is not yet as large for the Anthropocene as in the PETM (~2% vs. ~5%), but is strikingly sharp (Figs. 8 and 11a). Additionally, high-temper attached industrial burning has produced novel fly-ash and black carbon signals (Fig. 11b) that are now plobally correlatable (Rose, 2015; Novakov et al., 2003). The resultant global warming and scale relative (Fig. 11e and f) are only beginning, but have already produced physical, chemical and biological signals in the stratigraphical record (Table 2), including rapid poleward range expansion of species, as during the PETM. The Benthic Foraminiferal Extinction (BFE) event and other an amount biotic changes in the PETM represent Type 1 events, whereas a comparable, and more pervisive, interval of extinctions is already underway during the Anthropocene (Ceballos et al., 2015, 2020). The prolonged perturbations of the PETM over 100–200 kyr are consistent with a Type 3b episode, with a pre-onset phase equivalent to that evident prior to the GAEA.

The Late Quaternary Extinction (LQE) represents the first substantial human-caused transformation of the Earth's biota, which was followed by progressive replacement of wild-animal biomass by human and domestic animal biomass (Barnosky, 2008; Smil, 2011; Bar-On et al., 2018). In the Late Pleistocene, humans changed from acting as any other species within their ecosystem, to increasingly modifying other biota through cultural developments such as cooperative hunting and weapons. In the Holocene, ecosystems were further modified through agriculture, animal husbandry and settlements. However, the onset of those impacts was highly diachronous across an interval of more than three times the entire duration of the Holocene. These biotic transformations can neither be used as a narrative for justifying the Holocene, nor as a marker for that epoch. But, the diachronous nature of the LQE does not preclude the recognition of the Holocene as a

chronostratigraphic time unit distinct from the Pleistocene. Similarly, the diachronous accumulation of anthropogenic impacts over long time intervals — the "Anthropocene Event" of Gibbard et al. (2021, 2022) — does not preclude recognition of the Anthropocene Epoch as a chronostratigraphic unit, *sensu* Waters et al. (2016).

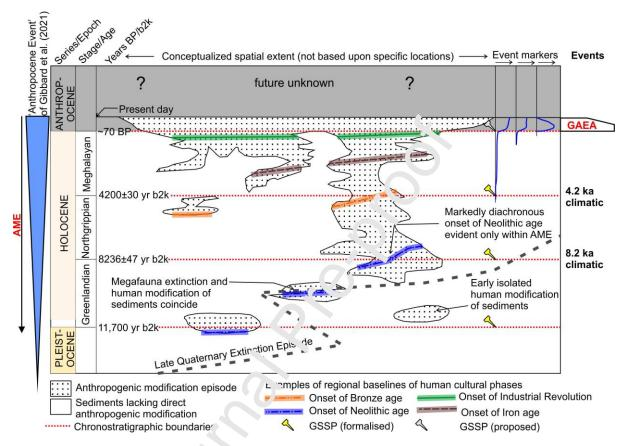
Events and episodes may be related to resilience theory, which states that a system subject to shock either recovers to its original state (Walker and Salt, 2006), or crosses a threshold and begins to operate in a different state. The interconnected components of Earth's biosphere, hydrosphere, cryosphere, atmosphere, and geosphere form a resilient Earth System, able to resist considerable disturbance. But, the Earth System has also changed state when disturbance overwhelmed the existing structure. 'Episodes' can be either: **state shifting**, like the GOE, with its fundamental change to all components of the Earth System, and the GOBE and Paleozoic Land Plant Radiation with their sustained increase in species biodiversity; or show **resilience to change** with Earth System recovery and maintenance of its pre-existing state. Resilience examples include the Mid-Miocene Climate Optimum (MMCO) and mid-Piacenzian Warm Period (mPWP), both warm interludes in an otherwise icehouse climate induced by late Cenozoic glaciation (Fig. 9). The Creta Leous OAE1a and OAE2 show ocean anoxia and CIEs that are similarly resilient, but contain s ate hifts in biodiversity. Resilience dynamics also apply to Type 2 events (Fig. 1), such as the impact of a tsunami, that do not overwhelm the Earth System. But Type 1 events, notably inclining the bolide impact at the K-Pg boundary, are unequivocally state-shifting.

5.2 Linkages between the GAEA and AME, ard their relation to the Anthropocene We identify the long history of transformative and propogenic alteration of the planet as an Anthropogenic Modification Episode (AME) / rig. 13). In part analogous to a later modern human (sensu lato) biozone, including their fossil replans, it extends to incorporating human traces via physical and chemical modification of sediments. It fully recognizes the prolonged, diachronous, unfolding record of human—environmental interactions within a generally stable Holocene Earth System, whether they be deforestation, spread of agriculture, or urbanization as noted by, for example, Edgeworth et al. (2015), Elis et al. (2020), Gibbard et al. (2021, 2022), Ruddiman (2018) and Ruddiman et al. (2020). But sprice, speaking the long trajectory of human modification to the planet represents an episode, net a single event, or event array, as typically understood in the Quaternary.

Although loosely based on 'he concept that Gibbard et al. (2021, 2022) called an 'Anthropocene Event', the AME differs in that it is essentially geological, rather than interdisciplinary in nature. It contains many shorter-term or locally-scaled events nested within it, including local and regional events of geological and wider significance. Most notably, the AME includes the largely isochronous array of events of global reach recognised here as the Great Acceleration Event Array or GAEA (Fig. 13). Each event, with its stratigraphic marker(s), is consistent with the traditional event-stratigraphic concept. The GAEA, given its intensity, planetary significance and global isochroneity, justifies the transition from the Holocene into the Anthropocene as an epoch/series, much as do the transformative and globally-recognizable deep-time events discussed above. It also acknowledges the reality of the Anthropocene concept as proposed originally by Crutzen and Stoermer (2000) and Crutzen (2002), now widely used by the Earth System science (ESS) community and beyond, the globally isochronous geological signals of which have clear and demonstrable chronostratigraphic utility.

This chronostratigraphic Anthropocene concept, based upon a global response to focused human transformation of the planet, emphatically does not record the *first* human impact, nor does it

preclude or diminish in importance the long human record of influence extending back millennia. Rather, the proposed Anthropocene Epoch marks a point where overwhelming human impact has rapidly — essentially instantaneously in geological time— extensively and in many ways irreversibly modified the Earth System and produced globally recognizable geological signals coinciding precisely with the ESS definition (Steffen et al., 2016).



**Fig. 13.** Conceptualized visualisation of the relationships between chronostratigraphic units, isochronous event markers and the highly diachronous Anthropogenic Modification Episode (AME) and Late Quaternary Extintion Episode across the globe (regions schematic with no scale). The onset of archaeological ages (Neolitnic, Bronze and Iron ages) and characteristics of the onset of the Industrial Revolution are dischronous and preserved within the AME.

A chronostratigraphic inception based on stratigraphic signals associated with the mid-20<sup>th</sup> century is both appropriate and practical. The array of stratigraphic markers associated with this Earth System change (Table 2), that we term the GAEA, may be used both to define and characterise the ensuing stratigraphic unit and thus should be represented in potential GSSP sections. Defining an Anthropocene epoch guided by the GAEA, as for the Northgrippian and Meghalayan stages guided by the 8.2 ka and 4.2 ka climatic events (Table 1, Fig. 13), provides an explicitly isochronous framework for temporally constraining and analyzing the scale and nature of diachronous processes on Earth

Recognizing an Anthropogenic Modification Episode (AME) to encompass <u>all</u> of the time humans have been modifying the planet will go a long way towards improving communication by removing the ambiguity of how scientists and the general public are using the term Anthropocene. By contrast, giving the same name, Anthropocene, to both the extended diachronous episode (the

'Anthropocene Event' of Gibbard et al., 2021, 2022) and the chronostratigraphic unit, would be confusing, particularly given the association of the 'cene' suffix with series/epochs of the Cenozoic Erathem/Era and the original intent of the term. In this case, slow changes over many millennia (the AME) have precipitated, in the very recent past, a cascade of abrupt events (the GAEA). These have taken the Earth close to — or perhaps already beyond — major climatic and biospheric tipping points (Lenton et al., 2019), towards states outside of Quaternary and not just Holocene norms.

We stress the importance of differentiating between the long *process* leading to the Anthropocene, from the Late Quaternary Extinction Episode to the start of the Industrial Revolution, from the *results* of the Great Acceleration, leading to the geologically sudden onset of a different Earth System with a different sedimentary expression. Disentangling the process from the result is important, especially to help understand how the Anthropocene became reality.

Ultimately, the recognition of the Anthropocene as a chronostratigraphic unit in the GTS is justified through the planetary consequences of modern human impacts rather than its causes. The Cenozoic Era is justified by the fundamental transformation of biota across the planet, and not because of the cause of that transformation, the 66 Ma asteroid impact. An Antimapocene epoch clearly distinguishes the transformative role of technologically advanced by amans from the countless previous generations of human impact that had far fewer product effects on the Earth System. Indeed, a lower boundary for the Anthropocene series coincident with the Great Acceleration not only reflects the increasing numbers of people on the planet from 1950 onwards, but also their individually increasing rates of the consumption of raw materials, of land use, of farmed animals, of the production of multiple new products, and of the production of multiple new products, and of the people and their rapidly advancing technologies, forming a radical departure from the Holocene form.

# 6. Summary and conclusions

The planetary changes driven by humans can be placed within a geological event framework, but first it is necessary to define the meaning of the term 'event'. Significant 'events' have been used, or proposed, as guides for the baser of chronostratigraphic units, whereas the more protracted and complex examples, such as the Creat Oxidation 'Event' and Great Ordovician Biodiversification 'Event', are more properly termed 'episodes', as these contain multiple diachronous 'phases' as well as nested 'events'. With increating resolution, even relatively short-term phenomena such as the "0.2 Myr Paleocene—Eocthe informal Maximum may be seen to include multiple briefer events, and so be better described under the term 'episode'. In many of the cases described in this review, events are linked with, and are brief components of, much longer episodes. Events and episodes form a continuum: distinction is relatively straightforward between end-members, and is less obvious in the middle ground. At the scale of any study, 'events' are best reserved for those phenomena simple and brief enough to provide precise correlatory ties, as in the original definition and subsequent stratigraphic guidance, while 'episodes' are protracted, multifactorial and typically diachronous intervals.

Within this perspective, an Anthropogenic Modification Episode (AME) of at least ~50 ka duration may be proposed to encompass all geologically significant changes made by humans to the environment. Within that long AME are many more synchronous brief events. By far the most globally instantaneous and recognizable of these comprise the Great Acceleration Event Array (GAEA) that we recognise clustering around the mid-20<sup>th</sup> century. The signals are sufficiently strong and widespread in the geological record, and reflect planetary rearrangement of sufficient scale to be used in defining an Anthropocene at the rank of epoch/series. In applying event stratigraphy to

the Anthropocene in this more conventional way, chronostratigraphic classification is underpinned rather than replaced, via brief, relatively simple events with high, regional to global, correlation potential.

Some of these stratigraphic events are novel, with little or no precedent in Earth's geological record, such as the sedimentary dispersal of microplastics, of synthetic persistent organic pollutants, of myriad technofossil types, of fly-ash, and of artificial radionuclides. Other markers reflect state shifts in the Earth System: associated with reduced global biodiversity and the marked translocation of non-native species, global warming, sea-level rise and ocean acidification that ultimately make the Anthropocene radically distinct from the Holocene.

That the GAEA should guide the Anthropocene base is consistent with normal geological practice, such as the '8.2 ka climatic event' and '4.2 ka climatic event' used to subdivide the Holocene, the onset of the PETM hyperthermal event that defines the base of the Tocene, and the bolide impact event defining the Paleogene base.

We thus propose recognizing a long, slow-unfolding Anthropocene Mc Jification Episode (the AME), outside of formal chronostratigraphy, leading to and incorporating the Great Acceleration Event Array (the GAEA) that signals the onset of a chronostratigraphic Anthropocene epoch/series. This proposed terminology accurately reflects the various human caused changes to the planet, while acknowledging that many Earth System parameters have, in the past 70 years, escaped the envelope of variability of the Holocene Epoch.

## Acknowledgements

Contributing authors are members of the A. thrupocene Working Group (AWG), of the Subcommission on Quaternary Stratigraphy (SQL), a component body of the International Commission on Stratigraphy (ICS). The paper was inspired by a publication by Gibbard et al. (2021), which initiated our critical enquiry into the Anthropocene as a geological event.

#### Author contributions

All authors developed and contibuted to drafts of the text as part of their voluntary AWG efforts. The concept of the study was designed by C.W. in association with J.Za., M.J.H., S.T., M.Wi., A.B., M.Wa., and W.S. Table 1 v as developed by M.Wi., C.W., I.F. and M.Wa and Table 2 by C.W. in association with all authors. Tig. 1 was developed by C.W., M.Wi, S.W. and M.Wa, Figs. 2, 3, 5, 6, 7 and 12 were drafted by C.W., Fig. 4 by M.Wi., Fig. 8b by S.W., Fig. 9 by F.Mc. and M.Wi, Figs. 10 and 11 by S.T. and C.W. and Fig. 13 by R.L. and C.W. Harry Dowsett and Alan Haywood are thanked for providing original files used in the compilation of Fig. 9b, and Gabi Ogg for Fig. 8a (reproduced with permission from Elsevier).

## Declaration of competing interest

The authors declare that they have no known competing financial interests or personal
relationships that could have appeared to influence the work reported in this paper.

☑The authors declare the following financial interests/personal relationships which may be considered as potential competing interests:

Colin Waters (NB. funding is for AWG, which includes coauthors too) reports a relationship with Haus der Kulturen der Welt, Berlin that includes: funding grants.



# References

Ager, D.V. (1973). The Nature of the Stratigraphical Record, 1st ed. Chichester: John Wiley and Sons, 114 p.

Aigner, T. (1982) Calcareous Tempestites: Storm-dominated Stratification in Upper Muschelkalk Limestones (Middle Trias, SW-Germany). In: Einsele, G. and Seilacher, A. (eds) Cyclic and Event Stratification. Springer, Berlin, Heidelberg, pp. 180–198. https://doi.org/10.1007/978-3-642-75829-4\_13

Alegret, L., Arreguín-Rodríguez, G.J., Trasviña-Moreno, C.A. and Thomas, E. (2021). Turnover and stability in the deep sea: Benthic foraminifera as tracers of Paleogene global change. Global and Planetary Change, 196, 103372. https://doi.org/10.1016/j.gloplacha.2020.103372.

Aretz, M. and Corradini, C. (2021). Global review of the Devonian-Carboniferous Boundary: an introduction. Palaeobiodiversity and Palaeoenvironments, 101, 285–253. https://doi.org/10.1007/s12549-021-00499-8

Aubry, M-P., Ouda, K., Depuis, C. et al. (2007). The Global Stancard Stratotype-section and Point (GSSP) for the base of the Eocene Series in the Dababiya section (Egypt). Episodes, 30, 271–286. https://doi.org/10.7916/D8BP0C85

AWG (2019). Announcement by the Anthropocene Working Croup, 2019. http://quaternary.stratigraphy.org/working-groups/ar.hropocene/

Bagnell, A. and DeVries, T. (2021). 20<sup>th</sup> century cooling of the deep ocean contributed to delayed acceleration of Earth's energy imbalance. Noture Communications, 12, 4604. https://doi.org/10.1038/s41467-021-24472-3

Barnosky, A.D. (2008). Megafauna biomass to deoff as a driver of Quaternary and future extinctions. Proceedings of the National Academy of Sciences, 105 (Supplement 1), 11543-11548. https://doi.org/10.1073/pnas.0801018\_05

Barnosky, A.D., Matzke, N., Tomiye, S. et al. (2011). Has the Earth's sixth mass extinction already arrived? Nature, 471, 51–57. https://doi.org/10.1038/nature09678Barnosky, A.D., Holmes, M., Kirchholtes, R., et al. (2014). Fetude to the Anthropocene: Two new North American Land Mammal Ages (NALMAs). Anthropocene Review, 1(3), 225–242. https://doi.org/10.1177/2053019614547433

Bar–On, Y.M., Phillips, R. and Milo, R. (2018). The biomass distribution on Earth. Proceedings of the National Academy of Sciences, 115, 6506–6511. https://doi.org/10.1073/pnas.1711842115

Bartoli, G., Sarnthein, M., Weinelt, M., Erlenkeuser, H., Garbe-Schönberg, D and Lea, D.W. (2005). Final closure of Panama and the onset of northern hemisphere glaciation. Earth and Planetary Science Letters, 237, 33–44. https://doi.org/10.1016/j.epsl.2005.06.020

Baud, A., Jenny, J.P., Francus, P. and Gregory-Eaves, I. (2021). Global acceleration of lake sediment accumulation rates associated with recent human population growth and land-use changes. Journal of Paleolimnology, 66(4), 453-467. https://doi.org/10.1007/s10933-021-00217-6

Bautista, A.T., Matsuzaki, H. and Siringan, F.P. (2016). Historical record of nuclear activities from <sup>129</sup>I in corals from the northern hemisphere (Philippines). Journal of Environmental Radioactivity, 164, 174–181. https://doi.org/10.1016/j.jenvrad.2016.07.022

Becker, R.T., Marshall, J.E.A. and Da Silva, A.-C. (2020). Chapter 22: The Devonian Period. In: Gradstein, F., Ogg, J., Schmitz, M. and Ogg, G. (eds.) A Geologic Time Scale 2020, Elsevier B.V. 733-810.

Bekker A., (2022). Huronian Glaciation. In: Gargaud M. et al. (eds) Encyclopedia of Astrobiology. Springer, Berlin, Heidelberg. https://doi.org/10.1007/978-3-642-27833-4\_742-5

Beil, S., Kuhnt, W., Holbourn, A., Scholz, F., Oxmann, J., Wallmann, K., Lorenzen, J., Aquit, M., Chellai, E.-H. et al. (2020). Cretaceous oceanic anoxic events prolonged by phosporous cycle feedbacks. Climate of the Past, 16, 757–782. https://doi.org/10.5194/cp-16-757-2020

Bengtson, P., Cobban, W.A., Dodsworth, P.A.U.L. and Gale, A.S. (1996). The Turonian stage and substage boundaries. Bulletin de l'Institut royal des Sciences naturelles de Belgique, Sciences de la Terre, 66(69), e79.

Bigus, P., Tobiszewski, M. and Namieśnik, J. (2014). Historical records of organic pollutants in sediment cores. Marine Pollution Bulletin, 78(1), 26–42. https://doi.org/10.1016/j.marpolbul.2013.11.008

Bindler, R., Renberg, I., Anderson, N.J., Appleby, P.G., Emtery J. O. and Boyle, J., 2001. Pb isotope ratios of lake sediments in West Greenland: inferences or po. ution sources. Atmospheric Environment, 35(27), 4675–4685.

Bini, M., Zanchetta, G., Perşoiu, A., Cartier, R., Catal I, /.., Cacho, I., Dean, J. R., Di Rita, F., Drysdale, R. N., Finnè, M., Isola, I., Jalali, B., Lirer, F., Magri, D. Masi, A., Marks, L., Mercuri, A. M., Peyron, O., Sadori, L., Sicre, M.-A., Welc, F., Zielhofer, C. and Bruset, E. (2019). The 4.2 ka BP Event in the Mediterranean region: an overview. Climate of the Past, 15, 555–577. https://doi.org/10.5194/cp-15-555-2019, 2019.

Bond, T.C., Bhardwaj, E., Dong, R. Jogani, K. Jung, S., Roden, C., Streets, D.G. and Trautmann, N.M. (2007). Historical emissions of black and arganic carbon aerosol from energy-related combustion, 1850–2000. Global Biogeochemical Cycles, 21, GB2018. https://doi.org/10.1029/2006GB002840

Björck, S., Walker, M.J.C., Cwyna. L.C., Johnsen, S., Knudsen, K.-L., Lowe, J.J., Wohlfarth, B., INTIMATE Members (1998). An awant stratigraphy for the Last Termination in the North Atlantic region based on the Green and ice-core record: a proposal by the INTIMATE group. Journal of Quaternary Science, 13, 2°3–292. https://doi.org/10.1002/(SICI)1099-1417(199807/08)13:4<283. AID-JQS386>3.0.CO;2-A

Böhme, M. (2003). The Miocene Climatic Optimum: Evidence from ectothermic vertebrates of Central Europe. Palaeogeography, Palaeoclimatology, Palaeoecology, 195, 389–401. https://doi.org/10.1016/S0031-0182(03)00367-5

Boulila, S., Charbonnier, G., Spangenberg, J.E., Gardin, S., Galbrun, B., Briard, J. and Le Callonnec, L. (2020). Unraveling short- and long-term carbon cycle variations during the Oceanic Anoxic Event 2 from the Paris Basin Chalk. Global and Planetary Change, 186, 103126, https://doi.org/10.1016/j.gloplacha.2020.103126

Boutron, C.F., Candelone, J.P. and Hong, S. (1995). Greenland snow and ice cores: Unique archives of large-scale pollution of the troposphere of the Northern Hemisphere by lead and other heavy metals. Science of the Total Environment, 160, 233–241. https://doi.org/10.1016/0048-9697(95)04359-9

Bowen, G.J. and Zachos, J.C. (2010). Rapid carbon sequestration at the termination of the Palaeocene–Eocene Thermal Maximum. Nature Geoscience, 3(12), 866–869. https://doi.org/10.1038/ngeo1014

Bowen, G.J., Maibauer, B.J., Kraus, M.J. et al. (2015). Two massive, rapid releases of carbon during the Paleocene-Eocene thermal maximum. Nature Geoscience, 8, 44–47. https://doi.org/10.1038/ngeo2316

Bowman, C.N., Young, S.A., Kaljo, D., Eriksson, M.E., Them, T.R., Hints, O., Martma, T. and Owens, J.D. (2019). Linking the progressive expansion of reducing conditions to a stepwise mass extinction event in the late Silurian oceans. Geology, 47, 968–972. https://doi.org/10.1130/G46571.1

Brinkhuis, H., Collinson, M.E., Sluijs, A., Sinninghe-Damste, J.S. et al., (2006). Episodic fresh surface waters in the Eocene Arctic Ocean. Nature, 441, 606–609. https://doi.org/10.1038/nature04692

Brook, B.W. and Barnosky, A.D. (2012). Quaternary extinctions and the link to climate change. In: Saving a Million Species: Extinction Risk from Climate Change, ed. . Ha mah, Island Press, Washington, D.C. pp. 179-198.

Bryn, P., Solheim, A., Berg, K., Lien, R., Forsberg, C.F., Haflida, an, H., Ottesen, D. and Rise, L. (2003). The Storegga Slide Complex: repeated large scale sliding in reconse to climatic cyclicity, in: Locat, J., Mienert, J. (Eds.), Submarine Mass Movements and their Consequences Advances in Natural and Technological Hazards Research, vol. 19. Kluwer Academic Publishers, Dordrecht, pp. 215–222.

Bryndum-Buchholz, A., Prentice, F., Tittensor, D.P. Blanchard, J.L., Cheung, W.W.L., Christensen, V., Galbraith, E.D., Maury, O. and Lotze, H.K. (2020). Differing marine animal biomass shifts under 21st century climate change between Canada's tribe oceans. Facets, 5, 105–122. https://doi.org/10.1139/facets-2019-0005

Bryndum-Buchholz, A., Boyce, D.G., Tit ers r, D.P., Christensen, V., Bianchi, D. and Lotze, H.K. (2020b). Climate-change impacts and fish cries management challenges in the North Atlantic Ocean. Marine Ecology Progress Series, 646, 1–17. https://doi.org/10.3354/meps13438

Burgess, S.D., Bowring, S.A., She, S.-Z. et al. (2014). High-precision timeline for Earth's most severe extinction. Proceedings of the chartonal Academy of Sciences, 111, 3316–3321. https://doi.org/10.1073/plas.1317692111

Burke, K.D., Williams, J.W., `handler, M.A., Haywood, A.M., Lunt, D.J. and Otto-Bliesner, B.L. (2018). Pliocene and Eocene provide best analogs for near-future climates. Proceedings of the National Academy of Sciences, 115, 13288–13293. https://doi.org/10.1073/pnas.1809600115

Burrows, M.T., Schoeman, D.S., Buckley, L.B. et al. (2011). The pace of shifting climate in marine and terrestrial ecosystems. Science, 334, 652–655. https://doi.org/10.1126/science.1210288.

Calner, M. (2008). Silurian global events – at the tipping point of climate change. In: Elewa, A.M.T. (ed.), Mass Extinction, Springer, pp. 21–57.

Candelone, J.P. and Hong, S. (1995). Post-Industrial Revolution changes in large-scale atmospheric pollution of the northern hemisphere by heavy metals as documented in central Greenland snow and ice. Journal of Geophysical Research, 100, 16605–16616. https://doi.org/10.1029/95JD00989

Carmichael, M.J., Pancost, R.D. and Lunt, D.J. (2018). Changes in the occurrence of extreme precipitation events at the Paleocene–Eocene thermal maximum. Earth and Planetary Science Letters, 501, 24–36. https://doi.org/10.1016/j.epsl.2018.08.005

Carmichael, S.K., Waters, J.A., Königshof, P., Suttner, T.J., Kido, E. et al. (2019). Paleogeography and paleoenvironments of the Late Devonian Kellwasser event: A review of its sedimentological and geochemical expression. Global and Planetary Change, 183, 102984. https://doi.org/10.1016/j.gloplacha.2019.102984

Caruthers, A.H., Smith, P.L. and Gröcke, D.R. (2013). The Pliensbachian—Toarcian (Early Jurassic) extinction, a global multi-phased event. Palaeogeography, Palaeoclimatology, Palaeoecology, 386, 104—118. https://doi.org/10.1016/j.palaeo.2013.05.010

Catling, D.C. and Zahnle, K.J. (2020). The Archean atmosphere. Science Advances, 6, eaax1420. https://doi.org/10.1126/sciadv.aax1420

Ceballos, G., Ehrlich, P.R., Barnosky, A.D., et al. (2015). Accelerated modern human–induced species losses: Entering the sixth mass extinction. Scientific Advances, 1(5), e1400253. https://doi.org/10.1126/sciadv.1400253

Ceballos, G., Ehrlich, P.R. and Raven, P.H. (2020). Vertebrates on the brink as indicators of biological annihilation and the sixth mass extinction. Proceedings of the Mathinal Academy of Sciences, 117, 13596–13602. https://doi.org/10.1073/pnas.1922686117

Channell, J.E.T., Singer, B.S. and Jicha, B.R. (2020). Timing of Quaternary geomagnetic reversals and excursions in volcanic and sedimentary archives. Quaternary Science Reviews, 228, 1–29. https://doi.org/10.1016/j.quascirev.2019.106114

Clark, P.U., Shakun, J.D., Marcott, S.A., et al. 2016 Consequences of twenty-first-century policy for multi-millennial climate and sea-level change. N ture Climate Change 6, 360–369. https://doi.org/10.1038/nclimate2923

Cohen, K.M., Finney, S.C., Gibbard, P.L. and Fan, J.X. (2013). The ICS International Chronostratigraphic Chart. Episodes, 3/(3), 199–204. https://doi.org/10.18814/epiiugs/2013/v25i3/002

Collinson, M.E., Smith, S.E., van Konijnonburg-van Cittert, J.H.A., Batten, D.J., van der Burgh, J., Barke, J. and Marone, F. (2013). Yew observations and synthesis of Paleogene heterosporous water ferns. International Journal of Plant Sciences, 174, 350–363. https://doi.org/10.1086/668249

Cramer, B.B. and Jarvis, '(2020). Chapter 11: Carbon Isotope Stratigraphy. In: Gradstein, F., Ogg, J., Schmitz, M. and Ogg, G. (ea..) A Geologic Time Scale 2020, Elsevier B.V. 309-343.

Cramer, B.S. and Kent, D.V. (2005). Bolide summer: The Paleocene/Eocene thermal maximum as a response to an extraterrestrial trigger. Palaeogeography, Palaeoclimatology, Palaeoecology, 224(1-3), 144–166. https://doi.org/10.1016/j.palaeo.2005.03.040

Crouch, E.M., Heilmann-Clausen, C., Brinkhuis, H., Morgans, H.E.G., Rogers, K.M., Egger, H. and Schmitz, B. (2001). Global dinoflagellate event associated with the late Paleocene thermal maximum. Geology 29, 315–318. https://doi.org/10.1130/0091-7613(2001)029<0315:GDEAWT>2.0.CO;2

Crutzen, P.J. (2002). Geology of mankind. Nature, 415, p. 23. https://doi.org/10.1007/978-3-319-27460-7 10

Crutzen, P.J. and Stoermer, E.F. (2000). The "Anthropocene". Global Change. IGBP Newsletter, 41, 17–18.

Dahl, T.W. and Arens, S.K.M. (2020). The impacts of land plant evolution on Earth's climate and oxygenation state – An interdisciplinary review. Chemical Geology 547, 119665. https://doi.org/10.1016/j.chemgeo.2020.119665

Dansgaard, W., Johnsen, S.J., Clausen, H.B., Dahl-Jensen, D., Gundestrup, N.S., Hammer, C.U., Hvidberg, C.S., Steffensen, J.P., Sveinbjörnsdottir, A.E., Jouzel, J. and Bond, G. (1993). Evidence for general instability of past climate from a 250-kyr ice-core record. Nature 364, 218–220. https://doi.org/10.1038/364218a0.

Davies, N.S. and Gibling, M.R. (2010). Cambrian to Devonian evolution of alluvial systems: the sedimentological impact of the earliest land plants. Earth-Science Reviews, 98, 171–200. https://doi.org/10.1016/j.earscirev.2009.11.002

Dearing, J.A. and Jones, R.T. (2003). Coupling temporal and spatial dimensions of global sediment flux through lake and marine sediment records. Global and Planetary Change, 39, 147–168. https://doi.org/10.1016/S0921-8181(03)00022-5

Denison, C.N. (2021). Stratigraphic and sedimentological aspects of the worldwide distribution of *Apectodinium* in Paleocene/Eocene Thermal Maximum depocits. Goological Society, London, Special Publications, 511. https://doi.org/10.1144/SP511-2020-46

Dickens, G.R., O'Neil, J.R., Rea, D.K., and Owen, R.M. (1995). Dissociation of oceanic methane hydrate as a cause of the carbon isotope excursion at the end of the Paleocene. Paleoceanography, 10(6), 965–971. https://doi.org/10.1029/95PA0208.

Dowsett, H.J., Robinson, M.M., Stoll, D.K., Foley, K.M., Johnson, A.L.A., Williams, M. and Riesselman, C.R. (2013). The PRISM (Pliocene palaeoclimator reconstruction: time for a paradigm shift. Philosophical Transactions of the Royal Society A 371, 20120524. http://dx.doi.org/10.1098/rsta.2012.0524

Edgeworth, M., Richter, D.DeB., Waters, C.A., Haff, P., Neal, C. and Price, S.J. (2015). Diachronous beginnings of the Anthropocene: The lower bounding surface of anthropogenic deposits. Anthropocene Review 2(1), 33–58. https://doi.org/10.1177/2053019614565394

Edgeworth, M., Ellis, E.C., Gibb. rd P., Neal, C. and Ellis, M. (2019). The chronostratigraphic method is unsuitable for determining the start of the Anthropocene. Progress in Physical Geography 43(3) 334–344. https://doi.org/10.1177/0309133319831673

Edwards, D., Cherns, L. and Raven, J.A. (2015). Could land-based early photosynthesizing ecosystems have bioengineered the planet in mid-Palaeozoic times? Palaeontology, 58(5), 803–837. https://doi.org/10.1111/pala.12187

Ellis, E.C., Beusen, A.H. and Goldewijk, K.K. (2020). Anthropogenic Biomes: 10,000 BCE to 2015 CE. Land, 9 (5), 129. https://doi.org/10.3390/land9050129

EPICA Community Members (2006). One-to-one coupling of glacial climate variability in Greenland and Antarctica. Nature, 444, 195–198. https://doi.org/10.1038/nature05301

Fiałkiewicz-Kozieł, B., Smieja-Krol, B., Frontasyeva, M., Slowinski, M., Marcisz, K., Lapshina, E., Gilbert, D., Buttler, A., Jassey, V.E., Kaliszan, K., Laggoun-Defarge, F., Kolaczek, P. and Lamentowicz, M., (2016). Anthropogenic- and natural sources of dust in peatland during the Anthropocene. Scientific Reports, 6, 38731. https://doi.org/10.1038/srep38731

Fiałkiewicz-Kozieł, B., Bao, K. and Smieja-Król, B. (2022). Geographical drivers of geochemical and mineralogical evolution of Motianling peatland (Northeast China) exposed to different sources of rare earth elements and Pb, Nd, and Sr isotopes. Science of the Total Environment, 807, 150481. https://doi.org/10.1016/j.scitotenv.2021.150481

Friedlingstein, P., O'Sullivan, M., Jones, M.W. et al. (2020). Global Carbon Budget 2020. Earth System Science Data, 12(4), 3269–3340. https://doi.org/10.5194/essd-2021-386

Frieling, J., Svensen, H.H., Planke, S., Cramwinckel, M.J., Selnes, H. and Sluijs, A. (2016). Thermogenic methane release as a cause for the long duration of the PETM. Proceedings of the National Academy of Sciences, 113, 12059–12064. https://doi.org/10.1073/pnas.1603348113

Frieling, J., Peterse, F., Lunt, D.J., Bohaty, S.M., Sinninghe Damsté, J.S., Reichart, G.-J., and Sluijs, A., (2019). Widespread warming before and elevated barium burial during the Paleocene-Eocene Thermal Maximum: Evidence for methane hydrate release? Paleoce ography and Paleoclimatology, 34(4), 546–566. https://doi.org/10.1029/2018Pau03425

Gale, A.S., Mutterlose, J. and Batenburg, S. (2020). The Cretace ous Period, Chapter 27. In: Gradstein, F., Ogg, J., Schmitz, M. and Ogg, G. (eds.) A Geologic Time Scale 2020, Elsevier B.V. 1023-1086.

Gałuszka, A. and Rose, N. (2019). Organic compounds. In: Zaic siewicz, J., Waters, C., Williams, M. et al. (eds) The Anthropocene as a Geological Time Unit: A Guide to the Scientific Evidence and Current Debate. Cambridge: Cambridge University Press, pp. 196–192.

Gałuszka, A, and Wagreich, M. (2019). Metals. In: 'alasiewicz, J., Waters, C., Williams, M. et al. (eds) The Anthropocene as a Geological Time Unit A vuice to the Scientific Evidence and Current Debate. Cambridge: Cambridge University Press, pp. 173–186.

Gałuszka, A., Migaszewski, Z.M. and Rose, N.L. (2020). A consideration of polychlorinated biphenyls as a chemostratigraphic marker of the Analyspocene. The Anthropocene Review, 7(2) 138–158. https://doi.org/10.1177/2053019620216458

Garzione, C.N. (2008). Surface up oft of Tibet and Cenozoic global cooling. Geology. 36, 1003–1004. https://doi.org/10.1130/focus122003.1

Gibbard, P.L., Bauer, A.M., Lubaworth, M., Ruddiman, W.F., Gill, J.L., Merritts, D.J., Finney, S.C., Edwards, L.E., Walker, M.J. Maslin, M. and Ellis, E.C. (2021). A practical solution: the Anthropocene is a geological event, not a formal epoch. Episodes, https://doi.org/10.18814/epiiugs/2021/021029

Gibbard, P., Walker, M., Bauer, A., Edgeworth, M., Edwards, L., Ellis, E., Finney, S., Gill, J., Maslin, M., Merritts, D. and Ruddiman, W. (2022). The Anthropocene as an Event, not an Epoch. Journal of Quaternary Science. https://doi.org/10.1002/jqs.3416

Gibbs, S.J., Bown, P.R., Sessa, J.A. et al. (2006). Nannoplankton extinction and origination across the Paleocene-Eocene Thermal Maximum. Science, 314(5806), 1770–1773. https://doi.org/10.1126/science.1133902

Gingerich, P.D. (2006). Environment and evolution through the Paleocene–Eocene thermal maximum. Trends in Ecology & Evolution, 21(5), 246–253. https://doi.org/10.1016/j.tree.2006.03.006

Goldman, D., Sadler, P.M. and Leslie, S.A. (2020). Chapter 20: The Ordovician Period. In: Gradstein, F., Ogg, J., Schmitz, M. and Ogg, G. (eds.) A Geologic Time Scale 2020, Elsevier B.V. 631-694.

Graven, H.D. (2015). Impact of fossil fuel emissions on atmospheric radiocarbon and various applications of radiocarbon over this century. Proceedings of the National Academy of Sciences, 112, 9542–9545. https://doi.org/10.1073/pnas.1504467112

Graven H., Keeling, R.F. and Rogelj, J. (2020). Changes to carbon isotopes in atmospheric  $CO_2$  over the Industrial Era and into the future. Global Biogeochemical Cycles, 34, e2019GB006170. https://doi.org/10.1029/2019GB006170

Gulick, S.P.S., Bralower, T.J., Ormö, J. et al. (2019). The first day of the Cenozoic. Proceedings of the National Academy of Sciences, 116(39), 19342–19351. https://doi.org/10.1073/pnas.1909479116

Haff, P.K. (2014). Technology as a geological phenomenon: Implications for human well-being. In Waters, C.N., Zalasiewicz, J.A., Williams, M., Ellis, M.A. and Snelling, A.M. (Eds.), A stratigraphical basis for the Anthropocene. Geological Society, London, Special Publications, 395. London, UK: Geological Society, pp. 301–309. https://doi.org/10.1144/SP395.1

Haff, P.K. (2019). The Technosphere and Its Relation to the Anthropocene. In: Zalasiewicz, J, Waters, C, Williams, M. et al. (eds) The Anthropocene as a Geological Time Unit: A Guide to the Scientific Evidence and Current Debate. Cambridge: Cambridge University Press, pp.138–143.

Haflidason, H., Lien, R., Sjerup, H.-P., Forsberg, C.F. and B yn, P.K. (2005). The dating and morphometry of the Storegga Slide. Marine and Petroleum Ceology, 22, 123–36. https://doi.org/10.1016/j.marpetgeo.2004.10.008

Halverson, G., Porter, S. and Shields, G. (2020). Chapter 17: The Tonian and Cryogenian Periods. In: Gradstein, F., Ogg, J., Schmitz, M. and Ogg, G. (els.) A. Geologic Time Scale 2020, Elsevier B.V. 495–519.

Han, Y.M., An, Z.S. and Cao, J.J. (2017). The Anthropocene—A potential stratigraphic definition based on black carbon, char, and soot reco. As. In: Encyclopedia of the Anthropocene. Reference Module in Earth Systems and Environmental Sciences. Elsevier Science, Amsterdam https://doi.org/10.1016/B978-0-12-109548-9.10001-6

Harper, D.A.T., Hammarlund, E.C. and Rasmussen, C.M.Ø. (2014). End Ordovician extinctions: A coincidence of causes. Gondwara Research, 25, 1294–1307. https://doi.org/10.1016/j.\_r.20.12.12.021

Harper, D.T., Hönisch, B., Ze ebe, R.E., Shaffer, G., Haynes, L.L., Thomas, E. and Zachos, J.C. (2020). The magnitude of surface ocean acidification and carbon release during Eocene Thermal Maximum 2 (ETM-2) and the Paleocene-Eocene Thermal Maximum (PETM). Paleoceanography and Paleoclimatology, 35(2), e2019PA003699. https://doi.org/10.1029/2019PA003699

Hastings, M.G., Jarvis, J.C. and Steig, E.J. (2009). Anthropogenic impacts on nitrogen isotopes of ice-core nitrate. Science, 324, 1288. https://doi.org/10.1126/science.1170510

Haywood, A.M., Dowsett, H.J. and Dolan, A.M. (2016). Integrating geological archives and climate models for the mid-Pliocene warm period. Nature Communications, 7, 10646. https://doi.org/10.1038/ncomms10646

Hazen, R.M., Papineau, D., Bleeker, W. et al. (2008). Mineral evolution. American Mineralogist, 93, 1639–1720. https://doi.org/10.2138/am.2008.2955

Hazen, R. M., Grew, E. S., Origlieri, M. J., and Downs, R. T. (2017). On the mineralogy of the "Anthropocene Epoch." American Mineralogist, 102, 595–611. https://doi.org/10.2138/am-2017-5875

Head, M.J., (2019). Formal subdivision of the Quaternary System/Period: Present status and future directions. Quaternary International, 500, 32–51. https://doi.org/10.1016/j.quaint.2019.05.018

Head, M.J. (2021). Review of the Early–Middle Pleistocene boundary and Marine Isotope Stage 19. Progress in Earth and Planetary Science, 8:50, 1–38. https://doi.org/10.1186/s40645-021-00439-2

Head, M.J., Pillans, B. and Farquhar, S. (2008). The Early–Middle Pleistocene Transition: characterization and proposed guide for the defining boundary. Episodes 31(2), 255–259. https://doi.org/10.18814/epiiugs/2008/v31i2/014

Head, M.J., Steffen, W., Fagerlind, D., Waters, C.N., Poirier, C., Syvitcki J., Zalasiewicz, J.A., Barnosky, A.D., Cearreta, A., Jeandel, C., Leinfelder, R., McNeill, J.R., Rose, N.L. Summerhayes, C., Wagreich, M. and Zinke, J. (2021). The Great Acceleration is real and provides a ruan itative basis for the proposed Anthropocene Series/Epoch. Episodes. https://doi.org/10.1881 +/ E. Niugs/2021/021031

Head, M.J., Zalasiewicz, J.A., Waters, C.N., Turner, S.D., Williams, M., Barnosky, A.D., Steffen, W., Wagreich, M., Haff, P.K., Syvitski, J., Leinfelder, R., McCar'ny, T.M.G., Rose, N.L., Wing, Scott, L., An, Z., Cearreta, A., Cundy, A.B., Fairchild, I.J., Han, Y., Ivar do Sci. J.A., Jeandel, C., McNeill, J.R., Summerhayes, C.P. (2022a). The Anthropocene is a prospective epoch/series, not a geological event. Episodes, https://doi.org/10.18814/epiiugs/2022/02/02

Head, M.J., Aubry, M.-P., Piller, W.E. and Waker M. (2022b). The Standard Auxiliary Boundary Stratotype: a proposed replacement for the Akiliary Stratotype Point in supporting a Global boundary Stratotype Section and Point (GSSP). Episodes, https://doi.org/10.18814/epiiugs/2022/022u12

Head, M.J., Zalasiewicz, J., Waters, C.N. Conner, S.D., Williams, M., Barnosky, A.D., Steffen, W., Wagreich, M., Haff, P., Syvitski, J., Lonfelder, R., McCarthy, F.M.G., Rose, N.L., Wing, S.L., An, Z., Cearreta, A., Cundy, A.B., Fairchila, J., Han, Y., Ivar do Sul, J.A., Jeandel, C., McNeill, J.R., Summerhayes, C.P. (in press) The proposed Anthropocene Epoch/Series is underpinned by a rich array of mid-20th century stratignaphic event signals. Journal of Quaternary Science.

Heinrich, H. (1988). Origin, and consequences of cyclic ice rafting in the northeast Atlantic Ocean during the past 130,000 years. Quaternary Research, 29(2), 142–152. https://doi.org/10.1016/0033-5894(88)90057-9

Henehan, M.J., Ridgwell, A., Thomas, E., Zhang, S., Alegret, L., Schmidt, D.N., Rae, J.W.B., Witts, J.D., Landman, N.H., Greene, S.E., Huber, B.T., Super, J.R., Planavsky, N.J., Hull, P.M. (2019). Rapid ocean acidification and protracted Earth system recovery followed the end-Cretaceous Chicxulub impact. Proceedings of the National Academy of Sciences, 116(45), 22500–22504. https://www.pnas.org/doi/full/10.1073/pnas.1905989116

Hodell, D.A., Channell, J.E.T., Curtis, J.H., Romero, O.E., Röhl, U. et al. (2008). Onset of "Hudson Strait" Heinrich events in the eastern North Atlantic at the end of the middle Pleistocene transition (640 ka)? Paleoceanography, 23, PA4218. https://doi.org/10.1029/2008PA001591

Hoffman, P.F., Abbot, D.S., Ashkenazy, Y., Benn, D.I., Cohen, P.A., Cox, G.M., Creveling, J.R., Donnadieu, Y., Erwin, D.H., Fairchild, I.J., Ferreira, D., Goodman, J.C., Halverson, G.P., Jansen, M.F., Le Hir, G., Love, G.D., Macdonald, F.A., Maloof, A.C., Ramstein, G., Rose, B.E.J., Rose, C.V.,

Tziperman, E., Voigt, A. and Warren, S.G. (2017). Snowball Earth climate dynamics and Cryogenian geology—geobiology. Science Advances, 3(11), e1600983. https://doi.org/10.1126/sciadv.1600983

Holbourn, A., Kuhnt, W., Schulz, M. and Erlenkeuser, H. (2005). Impacts of orbital forcing and atmospheric carbon dioxide on Miocene ice-sheet expansion. Nature, 438, 483–487. https://doi.org/10.1038/nature04123

Holtgrieve, G.W., Schindler, D.E., Hobbs, W.O. et al. (2011). A coherent signature of anthropogenic nitrogen deposition to remote watersheds of the northern hemisphere. Science, 334, 1545–1548. https://doi.org/10.1126/science.1212267

Hong, S., Candelone, J.-P., Patterson, C.C. and Boutron, C.F. (1996). History of ancient copper smelting pollution during Roman and Medieval times recorded in Greenland ice. Science, 272, 246–249. https://doi.org/10.1126/science.272.5259.246

Hua, Q., Turnbull, J.C., Santos, G.M., Rakowski, A.Z., Ancapichún, S., De Pol-Holz, R., Hammer, S., Lehman, S.J., Levin, I., Miller, J.B., Palmer, J.G. and Turney, C.S.M. 202.). Atmospheric Radiocarbon for the Period 1950–2019. Radiocarbon, 1–23. https://doi.org/10.1011/rdc.2021.95

Hutchinson, D.K., Coxall, H.K., Lunt, D.J., Steinthorsdottir, M., de Boer, A.M., Baatsen, M., von der Heydt, A., Huber, M., Kennedy-Asser, A.T., Kunzmann, L., Laol nt, J.-B., Lear, C.H., Moraweck, K., Pearson, P.N., Piga, E., Pound, M.J., Salzmann, U., Scher, H.D. Sijp, W.P., Śliwińska, K.K., Wilson, P. A. and Zhang, Z. (2021). The Eocene–Oligocene transition: a review of marine and terrestrial proxy data, models and model–data comparisons, Climate of the Past, 17, 269–315, https://doi.org/10.5194/cp-17-269-2021

Hylander, L.D. and Meili, M. (2002). 500 years of mercury production: global annual inventory by region until 2000 and associated emissions. The Science of the Total Environment, 304, 13–27. https://doi.org/10.1016/S0048-9697(02)005-3-3

lozza, S., Müller, C.E., Schmid, P. et al. (2003). Historical profiles of chlorinated paraffins and polychlorinated biphenyls in a dated sediment core from Lake Thun (Switzerland). Environmental Science & Technology, 42(4), 1045–1050. https://doi.org/10.1021/es702383t

IPCC (Intergovernmental Panel on Climate Change) (2021). Summary for Policymakers. In: Climate Change 2021: The Physical Science Basis. Contribution of Working Group I to the Sixth Assessment Report of the Intergovernmental Panel on Climate Change [Masson-Delmotte, V., Zhai, P., Pirani, A. et al. (eds.)]. Cambridge L'mversity Press, 41pp.

IUCN 2021. The IUCN Red List of Threatened Species. Version 2021-2. https://www.iucnredlist.org. Downloaded on [last accessed 26th October 2021].

Jonkers, L., Hillebrand, H. and Kucera, M. (2019). Global change drives modern plankton communities away from the pre-industrial state. Nature 570(7761), 372–375. https://doi.org/10.1038/s41586-019-1230-3

Kasbohm, J. and Schoene, B. (2018). Rapid eruption of the Columbia River flood basalt and correlation with the mid-Miocene climate optimum. Science Advances, 4, eaat8223. https://doi.org/10.1126/sciadv.aat8223

Kaufman, D., McKay, N., Routson, C., Erb, M., Dätwyler, C., Sommer, P.S., Heiri, O. and Davis, B. (2020). Holocene global mean surface temperature, a multi-method reconstruction approach. Scientific Data, 7, 201. https://doi.org/10.1038/s41597-020-0530-7

Kelly, D.C., Bralower, T.J. and Zachos, J.C. (1998). Evolutionary consequences of the latest Paleocene thermal maximum for tropical planktonic foraminifera. Palaeogeography, Palaeoclimatology, Palaeoecology, 141, 139–161. https://doi.org/10.1016/S0031-0182(98)00017-0

Kelly, D.C., Zachos, J.C., Bralower, T.J. and Schellenberg, S.A. (2005). Enhanced terrestrial weathering/runoff and surface ocean carbonate production during the recovery stages of the Paleocene-Eocene thermal maximum. Paleoceanography, 20, PA4023. https://doi.org/10.1029/2005PA001163

Kender, S., Bogus, K., Pedersen, G.K., Dybkjær, K., Mather, T.A., Mariani, E., Ridgwell, A., Riding, J.B., Wagner, T., Hesselbo, S.P. and Leng, M.J. (2021). Paleocene/Eocene rbon feedbacks triggered by volcanic activity. Nature communications, 12(1), 1–10. https://doi.org/10.1038/s41467-021-25536-0

Kennett, J.P. and Stott, L.D. (1991). Abrupt deep-sea warming, page 3 oceanographic changes and benthic extinctions at the end of the Palaeocene. Nature, 35. (6.341), 225–229. https://doi.org/10.1038/353225a0

King, M.D., Howat, I.M., Candela, S.G. et al., (2020). Dynamicice loss from the Greenland Ice Sheet driven by sustained glacier retreat. Communications Earth and Environment, 1(1). https://doi.org/10.1038/s43247-020-0001-2

Koch, P.L., and Barnosky, A.D. (2006). Late O Jati rnaily extinctions: State of the debate. Annual Review of Ecology, Evolution, and Systematic. 37, 215–250. https://doi.org/10.1146/annurev.ecolsy. 34.011802.132415

Koch, P.L., Zachos, J.C. and Gingerich, F.D \(\gamma^992\)). Correlation between isotope records in marine and continental carbon reservoirs near than Paleocene/Eocene boundary. Nature, 358, 319–322. https://doi.org/10.1038/358319a0

Koide, M., Goldberg, E.D., Herro, M.M. and Langway, C.C. (1977). Transuranic depositional history in South Greenland firn layers. Nature, 269, 137–139. https://doi.org/10.1038/269137a0

Knoll, A.H., Walter, M.N. Northonne, G.M. and Christie-Blick, N. (2006). The Ediacaran Period: a new addition to the geologic time: scale. Lethaia, 39, 13–30. https://doi.org/10.1080/00241160500409223

Kring, D.A. (2007). The Chicxulub impact event and its environmental consequences at the Cretaceous-Tertiary boundary. Palaeogeography, Palaeoclimatology, Palaeoecology, 255, 4–21. https://doi.org/10.1016/j.palaeo.2007.02.037

Kürschner, W.M., Kvaček, Z. and Dilcher, D.L. (2008). The impact of Miocene atmospheric carbon dioxide fluctuations on climate and the evolution of terrestrial ecosystems. Proceedings of the National Academy of Sciences, 105, 449–453. https://doi.org/10.1073/pnas.0708588105

Leckie, R.M., Bralower, T.J. and Cashman, R. (2002). Oceanic anoxic events and plankton evolution: Biotic response to tectonic forcing during the mid-Cretaceous. Paleoceanography, 17, 13-1–13-29: https://doi.org/10.1029/2001PA000623

Leinfelder, R. and Ivar do Sul, J.A. (2019). The Stratigraphy of Plastics and Their Preservation in Geological Records. In: Zalasiewicz, J., Waters, C., Williams, M. et al. (eds) The Anthropocene as a

Geological Time Unit: A Guide to the Scientific Evidence and Current Debate. Cambridge: Cambridge University Press, pp. 147–155.

Lenton, T.M., Rockstrom, J., Gaffney, O., Rahmstorf, S., Richardson, K., Steffen, W. and Schellnhuber, H.J. 2019. Cimate tipping points – too risky to bet against. Nature, 575, 592–595.

LeRoy, M.A., Gill, B.C., Sperling, E.A., McKenzie, N.R., Park, T.-K.S. et al. (2021). Variable redox conditions as an evolutionary driver? A multi-basin comparison of redox in the middle and later Cambrian oceans (Drumian-Paibian). Palaeogeography, Palaeoclimatology, Palaeoecology, 566, 110209. https://doi.org/10.1016/j.palaeo.2020.110209

Lewis, A.R., Marchant, D.R., Ashworth, A.C. Hedenäs, L., Hemming, S.R., Johnson, J.V., Leng, M.J., Machlus, M.L., Newton, A.E., Raine, J.I., Willenbring, J.K., Williams, M. and Wolfe, A.P. (2008). Mid-Miocene cooling and the extinction of tundra in continental Antarctica. Proceedings of the National Academy of Sciences, 105, 10676–10680. https://doi.org//10.1073/k-as.0802501105

Li, Y.F. and Macdonald, R.W. (2005). Sources and pathways of seletted organochlorine pesticides to the Arctic and the effect of pathway divergence on HCH trends in Ciota: a review. Science of the Total Environment, 342, 87–106. https://doi.org/10.1016/j.scitcterv.2004.12.027

Lindström, S., van de Schootbrugge, B., Hansen, K.H., Pedersen, G.K., Alsen, P., Thibault, N., Dybkjær, K., Bjerrum, C.J. and Nielsen, L.H. (2017). A new correlation of Triassic-Jurassic boundary successions in NW Europe, Nevada and Peru, and the Central Atlantic Magmatic Province: A time-line for the end-Triassic mass extinction. Palaeogeography, Palaeocology, Palaeoecology, 478, 80–102. https://doi.org/10.1016/j.palaeo.2016.12.025

Lisiecki, L.E. and Raymo, M.E. (2005). A Plioce  $^{\circ}$ -Pleistocene stack of 57 globally distributed benthic  $\delta^{18}$ O records. Paleoceanography, 20, PAL 903. https://doi.org/10.1029/2004PA001071

Loarie, S.R., Duffy, P.B., Hamilton, H. et al (1909). The velocity of climate change. Nature, 462, 1052–1055. https://doi.org/10.1038/nature18619

Logan, C.A., Dunne, J.P., Ryan, J.S. et a. (2021). Quantifying global potential for coral evolutionary response to climate change. Nature Climate Change, 11, 537–542. https://doi.org/10.1038/s41558-021-01037-2

Lowe, J.J., Birks, H.H., b. 2012 S.J. et al. (1999). The chronology of palaeoenvironmental changes during the last Glacial–Holo ene transition: Towards an event stratigraphy for the British Isles. Journal of the Geological Society, 156, 397–410. https://doi.org/10.1144/gsjgs.156.2.0397

Lyons, S.L., Baczynski, A.A., Babila, T.L., Bralower, T.J., Hajek, E.A., Kump, L.R., et al. (2019). Palaeocene–Eocene thermal maximum prolonged by fossil carbon oxidation. Nature Geoscience, 12(1), 54–60. https://doi.org/10.1038/s41561-018-0277-3

MacFarling Meure, C., Etheridge, D.E., Trudinger, C. et al. (2006). Law Dome  $CO_2$ ,  $CH_4$  and  $N_2O$  ice core records extended to 2000 years BP. Geophysical Research Letters, 33(14), L14810, . https://doi.org/10.1029/2006GL026152

Marlon, J.R., Bartlein, P.J., Carcaillet, C., Gavin, D.G., Harrison, S.P., Higuera, P.E., Joos, F., Power, M.J. and Prentice, I.C. (2008). Climate and human influences on global biomass burning over the past two millennia. Nature Geoscience, 1(10), 697–702. https://doi.org/10.1038/ngeo313

Masson-Delmotte, V., Steen-Larsen, H.C., Ortega, P., Swingedouw, D., Popp, T., Vinther, B.M., Oerter, H., Sveinbjornsdottir, A.E., Gudlaugsdottir, H., Box, J.E., Falourd, S., Fettweis, X., Gallée, H.,

Garnier, E., Gkinis, V., Jouzel, J., Landais, A., Minster, B., Paradis, N., Orsi, A., Risi, C., Werner M., White, J.W.C. (2015). Recent changes in north-west Greenland climate documented by NEEM shallow ice core data and simulations, and implications for past-temperature reconstructions. The Cryosphere, 9, 1481–1504. https://doi.org/10.5194/tc-9-1481-2015

Mayewski, P.A., Lyons, W.B., Spencer, M.J., Twickler, M.S., Buck, C.F. and Whitlow, S. (1990). An ice-core record of atmospheric response to anthropogenic sulphate and nitrate. Nature, 346, 554–556. https://doi.org/10.1038/346554a0

Meinshausen, M., Vogel, E., Nauels, A. et al. (2017). Historical greenhouse gas concentrations for climate modelling (CMIP6). Geoscientific Model Development, 10, 2057–2116. https://doi.org/10.5194/gmd-10-2057-2017

Melchin, M.J., Sadler, P.M. and Cramer, B.D. (2020). Chapter 21: The Silurian Period. In: Gradstein, F., Ogg, J., Schmitz, M. and Ogg, G. (eds.) A Geologic Time Scale 2020. Elsevier B.V. 695–732.

Methner, K., Campani, M., Fiebig, J., Löffler, N., Kempf, O. and Mu ch, F. (2020). Middle Miocene long-term continental temperature change in and out of pace Vill. marine climate records. Scientific Reports, 10, 7989. https://doi.org/10.1038/s41598-020-64743-3

Miller, K.D. and Wright, J.D. (2017). Success and failure in Cer. pzoic global correlations using golden spikes: A geochemical and magnetostratigraphic perspective Episodes, March 2017. https://doi.org/10.18814/epiiugs/2017/v40i1/01700?

Molina, E., Alegret, L., Arenillas, I. et al., (2006). The Good Boundary Stratotype Section and Point for the base of the Danian Stage (Paleocene Paleogene, "Tertiary", Cenozoic) at El Kef, Tunisia - Original definition and revision. Episodes. 29, 1. 263–273. https://doi.org/10.18814/epiiugs/2006/19i4/004

Moore, E.A., and Kurtz, A.C. (2008). Black a rbon in Paleocene–Eocene boundary sediments: A test of biomass combustion as the PETM trigg... Palaeogeography, Palaeoclimatology, Palaeoecology, 267(1-2), 147–152. https://doi.org/10.1016/j.palaeo.2008.06.010

Mosbrugger, V., Utescher, T., and Discher, D.L. (2005). Cenozoic continental climatic evolution of Central Europe. Proceedings of the National Academy of Sciences, 102, 14964–14969. https://doi.org/10.1073/pnas.\505267102

Mouginot, J., Rignot, E., Bjø k, A.A. et al. (2019). Forty-six years of Greenland Ice Sheet mass balance from 1972 to 2018. Proceedings of the National Academy of Sciences, 116, 9239–9244. https://doi.org/10.1073/pnas.1904242116.

Muir, D.C.G. and Rose, N.L. (2007). Persistent organic pollutants in the sediments of Lochnagar. In: (Rose, N.L., Ed.) Lochnagar: The Natural History of a Mountain Lake, Developments in Paleoenvironmental Research. Dordrecht: Springer, 375–402.

Murphy, B.H., Farley, K.A. and Zachos, J.C. (2010). An extraterrestrial <sup>3</sup>He-based timescale for the Paleocene-Eocene thermal maximum (PETM) from Walvis Ridge, IODP Site 1266. Geochimica et Cosmochimca Acta, 74, 5098–5108. https://doi.org/10.1016/j.gca.2010.03.039

North American Commission on Stratigraphic Nomenclature (NACSN) (2005). North American Stratigraphic Code. American Association of Petroleum Geologists B, 89, 1547–1591. https://doi.org/10.1306/07050504129

Novakov, T., Ramanathan, V., Hansen, J.E. et al. (2003). Large historical changes of fossil-fuel black carbon aerosols. Geophysical Research Letters, 30(6), 1324, 57-1–57-4. https://doi.org/10.1029/2002GL016345

Nriagu, J.O. (1996). A history of global metal pollution. Science, 272, 5259, 223–224. https://doi.org/10.1126/science.272.5259.223

Ogg, J.G. (2020). Geomagnetic Polarity Time Scale. Chapter 5. In Gradstein, F.M., Ogg, J.G., Schmitz, M. and Ogg, G. (eds) A Geological Time Scale 2012. Elsevier, p. 159–192.

Onac, B.C., Mitrovica, J.X., Jinés, J., Asmerom, Y., Polyak, V.J., Tuccimei, P., Ashe, E.L., Fornós, J.J., Hoggard, M.J., Couson, S., Ginés, A., Soligo, M. and Villa, I.M. (2022). Exceptionally stable preindustrial sea level inferred from the western Mediterranean Sea. Science Advances, 8, eabm6185. https://doi.org/10.1126/sciadv.abm6185

Osterberg, E., Mayewski, P., Kreutz, K., Fisher, D., Handley, M., Sneed. J. Zdanowicz, C., Zheng, J., Demuth, M., Waskiewicz, M. and Bourgeois, J. (2008). Ice core record c frising lead pollution in the North Pacific atmosphere. Geophysical Research Letters, 35, LCGall. https://doi.org/10.1029/2007GL032680

Pabortsava, K. and Lampitt, R.S. (2020). High concentrations of plastic hidden beneath the surface of the Atlantic Ocean. Nature Communications, 11, 4073. http://doi.org/10.1038/s41467-020-17932-9

Pandolfi, J.M. (2015). Incorporating uncertainty in predicting the future response of coral reefs to climate change. Annual Review of Ecology, Evolution, and Systematics, 46, 281–303. https://doi.org/10.1146/annurev-ecolsys-12/21 3-05-811

Parmesan, C. (2006). Ecological and evolutionary responses to recent climate change. Annual Review Ecology, Evolution, and Systematics, 37, 657–669. https://doi.org/10.1146/annurev.ecols/ssc2091305.110100

Pawlik, L., Buma, B., Šamonil, P., Kv. ček, I., Gałązka, A., Kohout, P., and Malik, I. (2020). Impact of trees and forests on the Devonia landscape and weathering processes with implications to the global Earth's system properties. A critical review. Earth-Science Reviews, 205, 103200. https://doi.org/10.1016/j.earscirev.2020.103200

Pedro, J.B., Jochum, M., Ru, Ter'., C., He, F., Barker, S., and Rasmussen, S.O. (2018). Beyond the bipolar seesaw: Toward a p. ocess understanding of interhemispheric coupling. Quaternary Science Reviews, 192, 27–46. https://doi.org/10.1016/j.quascirev.2018.05.005

Peng, S.C., Babcock, L.E. and Ahlberg, P. (2020). Chapter 19: The Cambrian Period. In: Gradstein, F., Ogg, J., Schmitz, M. and Ogg, G. (eds.) A Geologic Time Scale 2020, Elsevier B.V. 565–629.

Penman, D.E. and Zachos, J.C. (2018). New constraints on massive carbon release and recovery processes during the Paleocene-Eocene Thermal Maximum. Environmental Research Letters, 13(10), 105008. https://doi.org/10.1088/1748-9326/aae285

Penman, D.E., Hönisch, B., Zeebe, R.E. et al. (2014). Rapid and sustained ocean acidification during the Paleocene-Eocene Thermal Maximum. Paleoceanography, 29, 357–369. https://doi.org/10.1002/2014PA002621

Pimm, S.L., Jenkins, C.N., Abell, R., Brooks, T.M., Gittleman, J.L., Joppa, L.N., Raven, P.H., Roberts, C.M. and Sexton, J.O. (2014). The biodiversity of species and their rates of extinction, distribution, and protection. Science, 344, 1246752. https://doi.org/10.1126/science.1246752

Poulton, S.W., Bekker, A., Cumming, V.M., Zerkle, A.L., Canfield, D.E. and Johnston, D.T. (2021). A 200-million-year delay in permanent atmospheric oxygenation. Nature, 592, 232–236. https://doi.org/10.1038/s41586-021-03393-7

Power, M.J., Marlon, J., Ortiz, N., Bartlein, P.J., Harrison, S.P., Mayle, F.E., Ballouche, A., Bradshaw, R.H., Carcaillet, C., Cordova, C. and Mooney, S. (2008). Changes in fire regimes since the Last Glacial Maximum: an assessment based on a global synthesis and analysis of charcoal data. Climate dynamics, 30(7-8), 887–907. https://doi.org/10.1007/s00382-007-0334-x

Prave, A.R. Kirsimäe, K., Lepland, A., Fallick, A.E., Kreitsmann, T., Deines, Y.E., Romashkin, A.E., Rychanchik, D.V., Medvedev, P.V., Moussavou, M., Bakakas, K. and Hodgskiss, M.S.W. (2022). The grandest of them all: the Lomagundi–Jatuli Event and Earth's oxygenation. Journal of the Geological Society, 179(1):jgs2021-036. http://dx.doi.org/10.1144/jgs2021-036

Rae, J.W.B., Zhang, Y.G., Liu, X., Foster, G.L., Stoll, H.M. and Whitefor R.D.M. (2021). Atmospheric CO<sub>2</sub> over the Past 66 Million Years from Marine Archives. Annual R<sub>2</sub>v<sub>1</sub>v<sub>2</sub>v<sub>3</sub> of Earth and Planetary Sciences, 49, 609–641. https://doi.org/10.1146/annurev-earth-082120 063026

Rasmussen, S.O., Bigler, M., Blockley, S.P., Blunier, T., Buchardt, S.L., Clausen, H.B., Cvijanovic, I., Dahl-Jensen, D., Johnsen, S.J., Fischer, H., Gkinis, V., Guillevic, A., Hoek, W.Z., Lowe, J.J., Pedro, J.B., Popp, T., Seierstad, I.K., Steffensen, J.P., Svensson, A.M., 'alle onga, P., Vinther, B.M., Walker, M.J.C., Wheatley, J.J. and Winstrup, M. (2014). A stratigraphic frame work for abrupt climatic changes during the Last Glacial period based on three synchronized Gracolland ice-core records: refining and extending the INTIMATE event stratigraphy. Quaternally, Science Review, 106, 14–28. https://doi.org/10.1016/j.quascirev.2014.09 JO.

Rawson, P.F., Allen, P.M., Bevins, R.E., Brenchle, P.J., Cope, J.C.W., Evans, J.A., Gale, A.S., Gibbard, P.L., Gregory, F.J., Hesselbo, S.P., Marshan, J.E.A., Knox, R.W.O.B., Oates, M.J., Riley, N.J., Rushton, A.W.A., Smith, A.G., Trewin, N.H. and Zalesiawicz, J.A. (2002). Stratigraphical Procedure. Geological Society, London, Professional Handbook, 22. 57.

Renne, P.R., Deino, A.L., Hilgen, F.I., Kriper, K.F., Mark, D.F., Mitchell III, W.S., Morgan, L.E., Mundil, R., Smit, J., 2013. Time scales of critical events around the Cretaceous–Paleogene boundary. Science, 339, 684–687. http://dx.doi.org/10.1126/science.1230492

Robinson, M.M., and  $S_h$  ive, W.E. (2019). Environmental and geomorphological changes on the eastern North American co. tinental shelf across the Paleocene–Eocene boundary. Paleoceanography and Paleoclimatology, 34(4), 715–732. https://doi.org/10.1029/2018PA003357

Rohde, R.A. and Muller, R.A. (2005). Cycles in fossil diversity. Nature, 434, 208–210. https://doi.org/10.1038/nature03339

Röhl, U., Westerhold, T., Bralower, T.J. and Zachos J.C. (2007). On the duration of the Paleocene–Eocene thermal maximum (PETM). Geochemistry, Geophysics, Geosystems, 8(12), Q12002. https://doi.org/10.1029/2007GC001784

Rose, N.L. (2015). Spheroidal carbonaceous fly-ash particles provide a globally synchronous stratigraphic marker for the Anthropocene. Environmental Science & Technology, 49, 4155–4162. https://doi.org/10.1021/acs.est.5b00543

Rubino, M., Etheridge, D.M. Trudinger, C.M. et al. (2013). A revised 1000 year atmospheric  $\delta^{13}$ C-CO<sub>2</sub> record from Law Dome and South Pole, Antarctica. Journal of Geophysical Research, 118, 8482–8499. https://doi.org/10.1002/jgrd.50668

Ruddiman, W.F., He, F., Vavrus, S.J. and Kutzbach, J.E. (2020). The early anthropogenic hypothesis: A review. Quaternary Science Reviews, 240, 106386. https://doi.org/10.1016/j.quascirev.2020.106386

Ruddiman, W.F. (2018). Three flaws in defining a formal 'Anthropocene'. Progress in Physical Geography: Earth and Environment, 42(4), 451–461. https://doi.org/10.1177/0309133318783142

Rush, W.D., Kiehl, J.T., Shields, C.A. and Zachos, J.C. (2021). Increased frequency of extreme precipitation events in the North Atlantic during the PETM: Observations and theory. Palaeogeography, Palaeoclimatology, Palaeoecology, 568, 110289. https://doi.org/10.1016/j.palaeo.2021.110289

Salvador, A. (1994). International Stratigraphic Guide. A Guide to Stratigraphic classification, terminology, and Procedure. The International Union of Geological Sciences and the Geological Society of America. 2nd Edition.

Sandom, C., Faurby, S., Sandel, B. and Svenning, J.-C. (2014). Global late Quaternary megafauna extinctions linked to humans, not climate change. Proceedings of the Rayal Society, B281, 20133254. https://doi.org/10.1098/rspb.2013.3254

Sano, S. (2003). Cretaceous oceanic anoxic events and their Nations to carbonate platform drowning episodes. Fossils, 74, 20-26. [in Japanese].

Schlanger, S.O. and Jenkyns, H.C. (1976). Cretaceous oce anic anoxic events: causes and consequences. Geologie en Mijnbouw, 55, 179–184

Schmitz, B. and Pujalte, V. (2007). Abrupt increase in seasonal extreme precipitation at the Paleocene-Eocene boundary. Geology, 35(3, 215–218. https://doi.org/10.1130/G23261A.1

Schulte, P., Alegret, L., Arenillas, I. et al. (2010). The Chicxulub asteroid impact and mass extinction at the Cretaceous-Paleogene boundary. Science, 327, 1214–1218. https://doi.org/10.1126/science.117726

Secord, R., Bloch, J.I., Chester, S.G., Loyer, D.M., Wood, A.R., Wing, S.L., Kraus, M.J., McInerney, F.A. and Krigbaum, J. (2012). Evolution of the earliest horses driven by climate change in the Paleocene-Eocene Thermal Maximum. Science., 335(6071), 959–962. https://doi.org/10.1126/science.1213859

Seebens, H., Blackburn T.11., D 'er, E.E., Genovesi, P., Hulme, P.E., Jeschke, J.M., Pagad, S. and 38 others (2018). No saturation in the accumulation of alien species worldwide. Nature Communications, 8, 14435 https://doi.org/10.1038/ncomms14435

Servais, T. and Harper, D.A.T. (2018). The Great Ordovician Biodiversification Event (GOBE): definition, concept and duration. Lethaia, 51, 151–164. https://doi.org/10.1111/let.12259

Servais, T., Cascales-Miñana, B. and Harper, D.A.T. (2021). The Great Ordovician Biodiversification Event (GOBE) is not a single event. Paleontological Research, 25(4), 315–328. https://doi.org/10.2517/2021PR001

Shevenell, A.E. (2016). Drilling and modelling studies expose Antarctica's Miocene secrets. Proceedings of the National Academy of Sciences, 113, 3419–3421. https://doi.org//10.1073/pnas.1601789113

Shields, G.A., Strachan, R.A., Porter, S.M. et al. (2021). A template for an improved rock-based subdivision of the pre-Cryogenian timescale. Journal of the Geological Society, 179. https://doi.org/10.1144/jgs2020-222

Sigl, M., Winstrup, M., McConnell, J.R., et al. (2015). Timing and climate forcing of volcanic eruptions for the past 2,500 years. Nature, 523, 543–549. https://doi.org/10.1038/nature14565

Sippel, S., Meinshausen, N., Székely, E., Fischer, E., Pendergrass, A.G., Lehner, F. and Knutti, R. (2021). Robust detection of forced warming in the presence of potentially large climate variability. Science Advances, 7(43), eabh4429. https://doi.org/10.1126/sciadv.abh4429

Smieja-Król, B., Fiałkiewicz-Kozieł, B., Michalska, A., Krzykawski, T. and Smołka-Danielowska, D. (2019). Deposition of mullite in peatlands of southern Poland: implications for recording large-scale industrial processes. Environmental Pollution, 250, 717–727. https://doi.org/10.1016/j.envpol.2019.04.077

Smil, V. (2011). Harvesting the Biosphere: the Human Impact. Population and Development Review 17(4), 613–636. https://doi.org/10.1111/j.1728-4457.2011.00450.x

Solomon, S., Plattner, G-K, Knutti, R. and Friedlingstein, P. (2009). Irreversible climate change due to carbon dioxide emissions. Proceedings of the National Academy o Sciences, 106, 1704–1709. https://doi.org/10.1073/pnas.0812721106

Speijer, R.P., Pälike, H., Hollis, C.J., Hooker J.J. and Ogg J.G. (2020). Chapter 28: The Paleogene Period. In: Gradstein, F., Ogg, J., Schmitz, M. and Ogg, G. (eds.) A Geologic Time Scale 2020, Elsevier B.V., 1087–1140.

Steffen, W., Crutzen, P. and McNeill, J. (2007). The / nt/irppocene: Are humans now overwhelming the great forces of Nature? Ambio, 36(8), 614–62 . https://doi.org/10.1579/0044-7447(2007)36[614:TAAHNO]2.0.CO;2

Steffen, W., Sanderson, A., Tyson, P. D., et al. (১၁)4). Global Change and the Earth System: A Planet under Pressure. The IGBP Book Series. Benin. Heidelberg, New York: Springer-Verlag.

Steffen, W., Broadgate, W., Deutsch, L., Gafiney, O. and Ludwig, C. (2015). The trajectory of the Anthropocene: The Great Acceleration. The Anthropocene Review, 2(1), 81–98, https://doi.org/10.1177/2053019614564785

Steffen, W., Leinfelder, R., Zalasiev Icz, J., Waters, C.N., Williams, M., Summerhayes, C., Barnosky, A.D., Cearreta, A., Crutzen, T., Fogeworth, M., Ellis, E.C., Fairchild, I.J., Gałuszka, A., Grinevald, J., Haywood, A., Ivar do S. J., Ieandel, C., McNeill, J.R., Odada, E., Oreskes, N., Revkin, A., Richter, D. deB, Syvitski, J., Vidas, D., Vagreich, M., Wing S.L., Wolfe, A.P. and Schellnhuber, H.J. (2016) Stratigraphic and Earth System approaches to defining the Anthropocene. Earth's Future, 4, 324–345. https://doi.org/10.1002/2016EF000379

Steffen, W., Rockström, J., Richardson, K., Lenton, T.M., Folke, C., Liverman, D., Summerhayes, C.P., Barnosky, A.D., Cornell, S.E., Crucifix, M., Donges, J.F., Fetzer, I., Lade, S.J., Scheffer, M., Winkelmann, R. and Schellnhuber, H.J. (2018). Trajectories of the Earth System in the Anthropocene. Proceedings of the National Academy of Sciences, 115, 8252–8259. https://doi.org/10.1073/pnas.1810141115

Strother, P.K. and Foster, C. (2021). A fossil record of land plant origins from charophyte algae. Science, 373(6556), 792–796. https://doi.org/10.1126/science.abj2927

Suess, H.E. (1955). Radiocarbon concentration in modern wood. Science, 122, 415–417. http://www.jstor.org/stable/1751568

Suganuma, Y., Okada, M., Head, M.J., Kameo, K., Haneda, Y., Hayashi, H., Irizuki, T., Itaki, T., Izumi, K., Kubota, Y., Nakazato, H., Nishida, N., Okuda, M., Satoguchi, Y., Simon, Q. and Takeshita, Y. (2021).

Formal ratification of the Global Boundary Stratotype Section and Point (GSSP) for the Chibanian Stage and Middle Pleistocene Subseries of the Quaternary System: the Chiba Section, Japan. Episodes 44(3), 317–347. https://doi.org/10.18814/epiiugs/2020/020080

Syvitski, J., Waters, C.N., Day, J., Milliman, J.D., Summerhayes, C., Steffen, W., Zalasiewicz, J., Cearreta, A., Gałuszka, A., Hajdas, I., Head, M.J., Leinfelder, R., McNeill, J.R., Poirier, C., Rose, N.L., Shotyk, W., Wagreich, M. and Williams, M., (2020). Extraordinary human energy consumption and resultant geological impacts beginning around 1950 CE initiated the proposed Anthropocene Epoch. Communications Earth & Environment, 1, 32, https://doi.org/10.1038/s43247-020-00029-y

Syvitski, J., Restrepo Angel, J., Saito, Y., Overeem, I., Vörösmarty, C., Wang, H. and Olago, D. (2022). Earth's sediment budget during the Anthropocene. Nature Reviews Earth & Environment, 3, 179–196. https://www.nature.com/articles/s43017-021-00253-w

Thomas, E. (1989). Development of Cenozoic deep-sea benthic foran iniferal faunas in Antarctic waters. In: Crame, J.A., ed., Origins and Evolution of the Antarctic Fiour. Geological Society Special Publication, 47, 283–296. https://doi.org/10.1144/GSL.SP.1989.04.101.21

Thomas, E. (2003). Benthic foraminiferal record across the Initial Frience Thermal Maximum, Southern Ocean Site 690. Causes and consequences of globally warm climates in the Early Paleogene. Geological Society of America Special Paper, (59, 19–331.

Tittensor, D.P., Novaglio, C., Harrison, C.S. et al. (2021), Next-generation ensemble projections reveal higher climate risks for marine ecosystems. Natural "im ite Change, 11, 973–981. https://doi.org/10.1038/s41558-021-01173-9

Vandenberghe, N., Hilgen, F.J. and Speijer, R. (2012). The Paleogene Period. Chapter 28. In Gradstein, F.M., Ogg, J.G., Schmitz, M. a. d Ogg, G. (eds) A Geological Time Scale 2012. Elsevier, p. 853–922.

van der Meulen, B., Gingerich, P.D., Lourens, L.J., Meijer, N., van Broekhuizen, S., van Ginneken, S., and Abels, H.A. (2020). Carbon isotope and mammal recovery from extreme greenhouse warming at the Paleocene–Eocene boundary in astronomically-calibrated fluvial strata, Bighorn Basin, Wyoming, USA. Earth and Planetary Science Lotters, 534, 116044. https://doi.org/10.1016/j.epsl.2019.116044

Van Kranendonk, M.J., Altı rma ın, W., et al. (2012). A chronostratigraphic division of the Precambrian: possibilities and challenges. In: Gradstein, F.M., Ogg, J.G., Schmitz, M. and Ogg, G. (eds). The Geologic Time Scyle 2012. Elsevier, 299–392.

Viglietti, P.A., Benson, R.E.J., Smith, R.M.H., Botha, J., Kammerer, C.F., Skosan, Z. and 17 others. (2021). Evidence from South Africa for a protracted end-Permian extinction on land. Proceedings of the National Academy of Sciences, 118, e2017045118. https://doi.org/10.1073/pnas.2017045118

Vinther, B., Clausen, H.B., Johnsen, S.J., Rasmussen, S.O., Andersen, K.K., Buchardt, S.L., Dahl-Jensen, D., Seierstad, I.K., Siggard-Andersen, M.-L., Steffensen, J.P., Svensson, A., Olsen, J. and Heinemeier, J. (2006). A synchronised dating of three Greenland ice cores throughout the Holocene. Journal of Geophysical Research, v. 111, D13102. https://doi.org/10.1029/2005JD006921

Wagreich, M. and Draganits, E. (2018). Early mining and smelting lead anomalies in geological archives as potential stratigraphic markers for the base of an early Anthropocene. The Anthropocene Review, 5(2), 177–201. https://doi.org/10.1177/2053019618756682

Walker, B. and Salt, D. (2006). Resilience thinking: Sustaining ecosystems and people in a changing world. Island Press: Washington, Covelo, London, pp. 174.

Walker, M.J.C., Björck, S., Lowe, J.J., Cwynar, L.C., Johnsen, S., Knudsen, K.-L., Wohlfarth, B., INTIMATE group (1999). Isotopic 'events' in the GRIP ice core: a stratotype for the Late Pleistocene. Quaternary Science Reviews, 18, 1143–1150. https://doi.org/10.1016/S0277-3791(99)00023-2

Walker, M., Johnsen, S., Rasmussen, S.O., Popp, T., Steffensen, J.-P., Gibbard, P., Hoek, W., Lowe, J., Andrews, J., Björck, S., Cwynar, L.C., Hughen, K., Kershaw, P., Kromer, B., Litt, T., Lowe, D.J., Nakagawa, T., Newnham, R. and Schwander, J. (2009). Formal definition and dating of the GSSP (Global Stratotype Section and Point) for the base of the Holocene using the Greenland NGRIP ice core, and selected auxiliary records. Journal of Quaternary Science, 24, 3–17. https://doi.org/10.1002/jqs.1227

Walker, M., Head, M.J., Berkelhammer, M., Björck, S., Cheng, H., Cwarar, L., Fisher, D., Gkinis, V., Long, A., Lowe, J., Newnham, R., Rasmussen, S. and Weiss, H. (2015). Torinal ratification of the subdivision of the Holocene Series/Epoch (Quaternary System/Period): two new Global Boundary Stratotype Sections and Points (GSSPs) and three new stages/s ibse ies. Episodes, 41(4), 213–223. https://doi.org/10.18814/epiiugs/2018/018016

Walker, M., Head, M.J., Berkelhammer, M., Björck, S., Ch. ng, H., Cwynar, L., Fisher, D., Gkinis, V., Long, A., Lowe, J., Newnham, R., Rasmussen, S. and Weis, H. (2019). Subdividing the Holocene Series/Epoch: formalisation of stages/ages and subseries/subepochs, and designation of GSSPs and auxiliary stratotypes. Journal of Quaternary Science, 21, 173–186. https://doi.org/10.1002/jqs.3097

Waters, C.N., Zalasiewicz, J., Summerhayes, C., Farnosky, A.D., Poirier, C., Gałuszka, A., Cearreta, A., Edgeworth, M., Ellis, E.C., Ellis, M., Jeandel, C., Eninfelder, R., McNeill, J.R., Richter, D. deB., Steffen, W., Syvitski, J., Vidas, D., Wagreich, M., W. Liams, M., An Zhisheng, Grinevald, J., Odada, E., Oreskes, N. and Wolfe, A.P., (2016). The Anthro Jo Che is functionally and stratigraphically distinct from the Holocene. Science. 351(6269), 137. http://woi.org/10.1126/science.aad2622

Waters, C.N., Zalasiewicz, J., Summerinayes, C., Fairchild, I.J., Rose, N.L., Loader, N.J., Shotyk, W., Cearreta, A., Head, M.J., Syvitski, I.P.M., Williams, M., Wagreich, M., Barnosky, A.D., An, Z., Leinfelder, R., Jeandel, C., Gałunzki, A., Ivar do Sul, J., Gradstein, F., Steffen, W., McNeill, J.R., Wing, S., Poirier, C. and Edgewor h, N., (2018). Global Boundary Stratotype Section and Point (GSSP) for the Anthropocene Series. Winere and how to look for potential candidates. Earth-Science Reviews, 178, 379-429. https://doi.org/10.1016/j.earscirev.2017.12.016

Webby, B.D. (2004). Introduction. In Webby, B.D., Paris, F., Droser, M.L. and Percival, I.G. (eds): The Great Ordovician Biodiversification Event, 1–37. Columbia University Press, New York.

Wei, S., Wang, Y., Lam, J.C. et al. (2008). Historical trends of organic pollutants in sediment cores from Hong Kong. Marine Pollution Bulletin, 57(6), 758–766. https://doi.org/10.1016/j.marpolbul.2008.03.008

Wellman, C.H. 2010. The invasion of the land by plants: when and where? New Phytologist, 188, 306–309. https://www.jstor.org/stable/40927865

Willeit, M., Ganopolski, A., Calov, R., Robinson, A. and Maslin, M. (2015). The role of  $CO_2$  decline for the onset of Northern Hemisphere glaciation. Quaternary Science Reviews, 119, 22–34. https://doi.org/10.1016/j.quascirev.2015.04.015

Williams, M., Zalasiewicz, J., Waters, C.N. et al. (2016). The Anthropocene: a conspicuous stratigraphical signal of anthropogenic changes in production and consumption across the biosphere. Earth's Future, 4, 34–53. https://doi.org/10.1002/2015EF000339

Williams, M., Leinfelder, R., Barnosky, A.D., Head, M.J., McCarthy, F.M.G., Cearreta, A., Himson, S., Holmes, R., Waters, C.N., Zalasiewicz, J., Turner, S., McGann, M., Hadly, E.A., Stegner, M.A., Pilkington, P.M., Kaiser, J., Berrio, J.C., Wilkinson, I.P., Zinke, J. and DeLong, K.L. (2022). Planetary-scale change to the biosphere signalled by global species translocations can be used to identify the Anthropocene. Palaeontology, e12618.

Wing, S.L. and Currano, E.D. (2013). Plant response to a global greenhouse 56 million years ago. American Journal of Botany, 100, 1234–1254. https://doi.org/10.3732/ajb.1200554

WWF 2020. Living Planet Report 2020. https://www.worldwildlife.org/publications/living-planet-report-2020

Yamano, H., Sugihara, K. and Nomura, K. (2011). Rapid poleward ringe expansion of tropical reef corals in response to rising sea surface temperatures. Geophysical Research Letters, 38, L04601, https://doi.org/10.1029/2010GL046474

Yang, X.-Q., Li, Z., Gao, B. and Zhou, Y.-Q. (2021). The Can price Drumian carbon isotope excursion (DICE) in the Keping area of the northwestern Tarim Basin, NV China. Palaeogeography, Palaeoclimatology, Palaeoecology, 571, 110385. https://doi.org/10.1016/j.palaeo.2021.110385

Zachos, J.C., Lohmann, K.C., Walker, J.C.G. and Wile, S.W. (1993). Abrupt climate change and transient climates during the Paleogene: A marine perspective. The Journal of Geology, 101(2), 100th Anniversary Symposium: Evolution of the Earth's Surface, 191–213. http://www.jstor.org/stable/30081147

Zachos, J.C., Röhl. U., Schellenberg, S.A. et. (2005). Rapid acidification of the ocean during the Paleocene–Eocene thermal maximum. Science, 308, 1611–161. https://doi.org/10.1126/science.11.9004

Zachos, J.C., Schouten, S., Bohat, S., Quattlebaum, T., Sluijs, A., Brinkhuis, H., Gibbs, S.J., and Bralower, T.J. (2006). Extreme var ning of mid-latitude coastal ocean during the Paleocene-Eocene Thermal Maximum: Inferences from TEX<sub>86</sub> and isotope data. Geology, 34, 737–740. https://doi.org/10.1130/272522.1

Zachos, J.C., Dickens, G.R. and Zeebe, R.E. (2008). An early Cenozoic perspective on greenhouse warming and carbon-cycle dynamics. Nature, 451, 279–283. https://doi.org/10.1038/nature06588

Zalasiewicz, J., Waters, C.N., Williams, M. Barnosky, A., Cearreta, A., Crutzen, P., Ellis, E., Ellis, M.A., Fairchild, I.J., Grinevald, J., Haff, P.K., Hajdas, I., Leinfelder, R., McNeill, J., Odada, E.O., Poirier, C., Richter, D., Steffen, W., Summerhayes, C., Syvitski, J.P.M., Vidas, D., Wagreich, M., Wing, S.L., Wolfe, A.P., Zhisheng, A. and Oreskes, N., (2015). When did the Anthropocene begin? A mid-twentieth century boundary level is stratigraphically optimal. Quaternary International. 383, 196–203. https://doi.org/10.1016/j.quaint.2014.11.045

Zalasiewicz, J., Waters, C.N., Summerhayes, C., Wolfe, A.P., Barnosky, A.D., Cearreta, A., Crutzen, P., Ellis, E.C., Fairchild, I.J., Gałuszka, A., Haff, P., Hajdas, I., Head, M.J., Ivar do Sul, J., Jeandel, C., Leinfelder, R., McNeill, J.R., Neal, C., Odada, E., Oreskes, N., Steffen, W., Syvitski, J.P.M., Wagreich, M., Williams, M., (2017). The Working Group on the 'Anthropocene': Summary of evidence and recommendations. Anthropocene. 19, 55–60. https://doi.org/10.1016/j.ancene.2017.09.001

Zalasiewicz, J., Waters, C.N., Head, M.J., Poirier, C., Summerhayes, C.P., Leinfelder, R., Grinevald, J., Steffen, W., Syvitski, J.P.M., Haff, P., McNeill, J.R., Wagreich, M., Fairchild, I.J., Richter, D.D., Vidas, D., Williams, M., Barnosky, A.D., Cearreta, A. (2019a). A formal Anthropocene is compatible with but distinct from its diachronous anthropogenic counterparts: a response to WF Ruddiman's 'three flaws in defining a formal Anthropocene'. Progress in Physical Geography, 43(3), 319–333. https://doi.org/10.1177/0309133319832607

Zalasiewicz, J., Summerhayes, C.P., Head, M.J. et al. (2019b). Stratigraphy and the Geological Time Scale. In: Zalasiewicz, J., Waters, C.N., Williams, M., Summerhayes, C. (editors). The Anthropocene as a Geological Time Unit: A Guide to the Scientific Evidence and Current Debate. Cambridge University Press, 11–31.

Zalasiewicz, J., Gabbott, S.E. and Waters C.N. (2019c). Chapter 23: Plastic Waste: how plastic has become part of the Earth's geological cycle. In: Letcher, T.M. and Va'lero, D.A. (eds.) Waste: A Handbook for Management, 2nd edition. Elsevier, New York, 443–452. 'SBN: 9780128150603.

Zalasiewicz, J., Waters, C. and Williams, M. (2020). Chapter 31: The Anthropocene. In: Gradstein, F., Ogg, J., Schmitz, M. and Ogg, G. (eds.) A Geologic Time Scale 2(20, 1 Isevier B.V. 1257–1280.

Zeebe, R.E., Zachos, J.C. and Dickens, G.R. (2009). Carbon dioxide forcing alone insufficient to explain Palaeocene–Eocene Thermal Maximum warming. Nature Geoleience, 2(8), 576–580. https://doi.org/10.1038/ngeo578

Zeebe, R.E., Dickens, G.R., Ridgwell, A. et al. (2014). Also t of carbon isotope excursion at the Paleocene-Eocene thermal maximum took millonnia. not 13 years. Proceedings of the National Academy of Sciences, 111, E1062–E1063. https://doi.org/10.1073/pnas.1321177111

Zeebe, R.E., Ridgwell, A., and Zachos, J. C (2016). Anthropogenic carbon release rate unprecedented during the past 66 million years. Nature Ceo. ience, 9, 325–329. https://doi.org/10.1038/ngeo2681

Zhou, C., Huyskens, M.H., Lang, X., Xiao. L. and Yin, Q.-Z. (2019). Calibrating the terminations of Cryogenian global glaciations. Geology, 47, 251-254. https://doi.org/10.1130/G45719.1