WANG Chi, BRANDUARDI-RAYMOND Graziella. Progress of Solar wind Magnetosphere Ionosphere Link Explorer (SMILE) mission. Chin. J. Space Sci., 2018, **38**(5):657-661. DOI:10.11728/cjss2018.05.657

# Progress of Solar Wind Magnetosphere Ionosphere Link Explorer (SMILE) Mission

# WANG Chi<sup>1</sup> BRANDUARDI-RAYMOND Graziella<sup>2</sup>

1(State Key Laboratory of Space Weather, National Space Science Center, Chinese Academy of Sciences, Beijing 100190)

2(Mullard Space Science Laboratory, University College London, UK)

Abstract SMILE (Solar wind Magnetosphere Ionosphere Link Explorer) mission is a joint ESA-CAS space science project. The working orbit is a  $19 R_e$  5000 km HEO with 4 scientific instruments: Soft X-ray Imager(SXI), Ultra-Violet Imager (UVI), Magnetometer (MAG) and Light Ion Analyzer (LIA). SMILE aims to understand the interaction between the solar wind and the Earth's magnetosphere through the images of SXI and UVI and in-situ measurement from LIA and MAG. After the kick-off in 2016, the SMILE project went to Phase A study. The mission adoption is scheduled for November 2018, with a target launch date in 2022–2023. In this paper, the background of the mission, scientific objectives, the design and characteristics of scientific instruments and the mission outline will be introduced in details.

Key words Space explore, SMILE mission Classified index P 3

### 1 Introduction

The SMILE (Solar wind Magnetosphere Ionosphere Link Explorer) mission was proposed as a candidate in response to the ESA & CAS (Chinese Academy of Sciences) joint call for a small class mission released in January 2015. SMILE aims at increasing our understanding of the connection between the interaction of the Solar wind with the Earth magnetosphere by looking at the nose and cusps of the magnetosphere, and the aurora at the North pole simultaneously, while monitoring the in-situ plasma environment. Following the recommendation of the joint scientific evaluation panel, SMILE was selected by SPC (Science Programme Committee) in November 2015, with a target launch date in early 2022. Final mission adoption by SPC (allowing the start of the implementation phase) is presently scheduled for November 2018. The SMILE mission is a joint ESA-CAS project, with the payloads funded by ESA Member States and CAS.

The Joint Scientific Evaluation Panel highly evaluated SMILE Mission: SMILE Mission will use novel soft X-ray imaging technology to obtain for the first time the global image of solar wind-Magnetosphere Ionosphere interaction. This is critical to quantitative analyzing and understanding of the global feature of the solar-terrestrial system.

SMILE mission is an international cooperation project of space science exploration jointly led by CAS and ESA, it is a new milestone of comprehensive and deep cooperation among scientists from both parties. CAS is responsible for the study and development of satellite Platform (PF), TC/TM (CLTC), Science Application System (SAS) as well as Ground Support System (GSS), also responsible for the development of Magnetometer (MAG) and Light Ion Analyzer (LIA). On the other hand, ESA is responsible for the study and development of Payload Module (PLM), Launch Vehicle, Launch Site and Science Operation Center (SOC), station support and service when it is necessary from Chinese part, also responsible for the development of Soft X-ray Imager (SXI) and Ultra-Violet Imager (UVI).

# 2 Scientific Objectives

Understanding and thus predicting the non-linear

Received 20 June 2018 E-mail: cw@spaceweather.ac.cn global system behavior of the magnetosphere has remained both the central objective and grand challenge of solar-terrestrial physics in particular for more than 50 years. In situ data have dramatically improved our understanding of the localized physical processes involved. However, piecing the individual parts together to make a coherent overall picture, capable of explaining and predicting the dynamics of the magnetosphere at the system level has proved to be extremely difficult.

The Science objects of SMILE mission are listed as follows.

(1) Explore the fundamental modes of the dayside solar wind/magnetosphere interaction. Determine when and where transient and steady magnetopause reconnection dominates. Determine how solar wind parameters, IMF clock angle and Mach numbers control magnetic reconnection. Quantitative estimates of the entry of energy and mass into the Earth's magnetosphere from solar wind.

(2) Understand the substorm cycle, Define the substorm cycle, including timing and flux transfer amplitudes. Determine how open flux control the sequence of the substorm process.

(3) Determine how CME-driven storms arise and develop. Find if there is any relation between ring current/partial ring current and magnetopause location during geomagnetic storms. Define the development of CME-driven storms, including whether they are sequences of substorms. Determine if storms affect the threshold of substorms. Determine if solar wind density, pressure, or IMF  $B_y$  affect storms. Figure 1 is the SXI intensity simulation result.

# 3 Scientific Payloads

In order to achieve the scientific objectives, four payloads will be installed on the SMILE satellite, SXI, UVI, MAG, and LIA. SXI will provide the X-image of day side magnetopause. UVI will provide the global distribution map of polar aurora. SXI and UVI will coordinate to provide the global image of solar wind-Magnetosphere Ionosphere interaction. MAG and LIA will measure magnetic field and plasma in the upstream solar wind and magnethosheath in-situ in real time to determine the original driver.

SXI is mainly developed by the University of Leicester, and NSSC takes part in the development (see Figure 2). The performances of SXI are as follows.

- (1) Energy band:  $0.2 \sim 5 \text{ keV}$ .
- (2) Optic FOV:  $\geq 27.3^{\circ} \times 15.6^{\circ}$ .
- (3) PSF (central focus): 6' FWHM.

(4) Detector energy resolution:  $\leq 42 \,\mathrm{eV}$ , at  $0.5 \,\mathrm{keV}$ .

(5) Time resolution:  $60 \,\mathrm{s}$ .

UVI is mainly developed by the University of Calgary and NSSC is a charge of the development of UVI-E (Electronics box) (see Figure 3). The main performances of UVI are as follows.

- (1) Wavelength band:  $140 \sim 180 \,\mathrm{nm}$ .
- (2) FOV:  $10^{\circ} \times 10^{\circ}$ .
- (3) Spatial resolution:  $0.04^{\circ}$ /pixel.

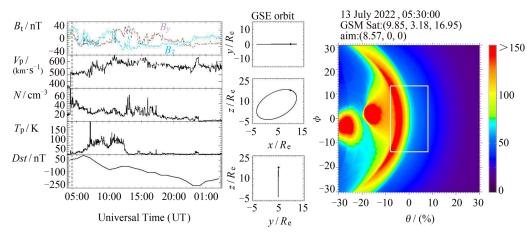


Fig. 1 MHD Simulation of the X-ray Intensity during a magnetic storm event on 17 March 2015. The left panel shows the time variation of solar wind parameters and the *Dst* index. From top to bottom, the parameters are interplanetary magnetic field, plasma velocity, number density, temperature, and *Dst*. The orbit of SMILE is plotted in the middle panel. The right panel presents the simulated X-ray image, with the white box showing the field of view of SXI

(4) Time resolution:  $60 \,\mathrm{s.}$ 

(5) Sensitivity: 20 Rayleigh (60 s exposure).

LIA is developed by NSSC, with a heritage from the payloads installed on Chang'E-1 and Chang'E-2. Figure 4 is the photograph of LIA.

The performances of LIA are as follows.

- (1) Energy range:  $50 \,\mathrm{eV} \cdot \mathrm{q}^{-1} \sim 20 \,\mathrm{keV} \cdot \mathrm{q}^{-1}$ .
- (2) Energy resolution  $(\Delta E/E) : \leq 10\%$ .

(3) View of azimuth angle:  $360^{\circ}$ .

(4) View of elevation angle:  $\geq 44^{\circ} (10 \sim 20 \text{ keV})$ , 90° ( $\leq 10 \text{ keV}$ ).

(5) Angular resolution:  $\leq 7.5^{\circ}$  in azimuth,  $\leq 6^{\circ}$  in elevation.

(6) Time resolution: 2 s.

MAG (see Figure 5) is being developed by NSSC and its performances are as follows.

(1) Measurement range: Science mode:  $\pm 12800 \,\mathrm{nT}$ ,

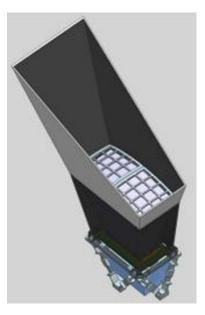


Fig. 2 Illustration diagram of SXI

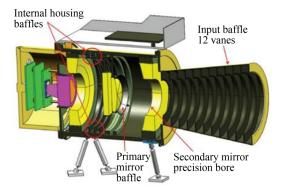


Fig. 3 Structure diagram of UVI

Ground testing mode:  $\pm 64000 \,\mathrm{nT}$ .

- (2) Resolution: 24 bit.
- (3) Noise:  $< 0.1 \,\mathrm{nT}$  (RMS).
- (4) Sampling rate: 40 Hz.

## 4 SMILE Mission

#### 4.1 Satellite System

Satellite Orbit is a big inclination and highly elliptic orbit with apogee about  $19 R_{\rm e}$  and a perigee altitude of about 5000 km. The inclination is about  $98.2^{\circ}$  if launched by Soyuz or Arian 62, or between  $63^{\circ}$  and  $100^{\circ}$  if launched by Vega-C, and the perigee argument is  $280^{\circ}$ .

SMILE is constituted by PlatForm (PF) and Pay Load Module (PLM) and is a three-axis stabilized satellite. CAS is in charge of the development of PF and ESA is in charge of the development of PLM. The mass of the satellite is less than 2000 kg and the envelope is less than  $\phi$ 2200 mm×3632 mm. X-band transmission will meet CCSDS standard, the data rate is 65 Mbps, data volume is 38.5 Gbits per orbit. Teleme-




Fig. 4 Picture of LIA



Fig. 5 Photograph of MAG

try and telecommand will be unified S-band TT&C system. The lifetime will be more than 3 years after being delivered to the user (see Figure 6).

#### 4.2 Launch Vehicle

Launch Vehicle is under ESA's responsibility. The options include dual launch by Soyuz or Ariane 62, or single launch by Vega-C into the initial orbit from Kourou.

#### 4.3 Launch Site

ESA is responsible for the launch site and launch service and will provide the ground segment support and logistics.

### 4.4 TC/TM

China Satellite Launch and Tracking Control General (CLTC) will be responsible for TC/TM of SMILE satellite. European Space Operation Center (ESOC) will be responsible for the TC/TM before the satellite separation with launch vehicle. Besides, ESA will also provide ground station support in case of emergency.

### 4.5 Ground Support System (GSS)

GSS has been constructed during the 12th Five-Year Plan and it will make some modifications according to the new requirements of the space science satellites during 13th Five-Year Plan. It is mainly responsible for the operation and management of payloads, scientific data receiving,  $L_0$  data processing, data archiving of different levels, and distribution service of scientific data to the science community.




Fig. 6 Diagram of the satellite structure

#### 4.6 Science Application System (SAS)

CAS will construct SAS located in NSSC and ESA will construct Science Operation Center (SOC) located in European Space Astronomy Center (ESAC). Both parties will cooperate coordinately to make science strategic plan and exploration plan, monitor the execution of the plan, analyze the performance of the payloads in orbit, implement the calibration of the payloads, produce quick look science data and produce  $L_1$  and above science data products.

# 5 Ground Segment-data Processing

Ground Segment (GS) of SMILE mission consists of SAS, GSS, and CLTC that belong to Chinese GS, also SOC and ESOC that belong to ESA's GS. The GS block diagram of SMILE mission is illustrated in Figure 7.

CLTC (CCC) will be responsible to compile commands of the satellite and upload TC through S-band ground station belong to CLTC, it will also use ESA's ground station during the LEOP and emergency condition. The S-band ground station will receive TM and transfer to GSS *via* CLTC, then GSS will perform the distribution.

ESA Troll X-band station as main and SanYa X-band station as redundancy will receive scientific data and transfer to GSS, GSS will make the sanity check, remove the duplicates and produce  $L_0$  data, then distribute  $L_0$  data to SAS and ESAC. ESAC is responsible to produce  $L_1$  and above data of SXI and UVI and transfer to SAS. SAS is responsible to produce  $L_1$  and above data of MAG and LIA and transfer four payloads products to GSS for archiving. GSS transfer all of the data products to ESAC for archiving. Another function of GSS is to provide the support and service of scientific data distribution to the science community.

# 6 Development Plan and Current Status

SMILE mission of CAS part was adopted by Bureau of Major Research and Development (BMRD) in November 2016 and went into Phase A study. After SMILE was selected by SPC in November 2015, SMILE mission of ESA part also went into Phase A study. Currently SMILE mission has already finished Instrument consolidation review, PF and PLM consolidation review as well as joint mission consolidation review. Next steps are ISRR (Instrument System Re-

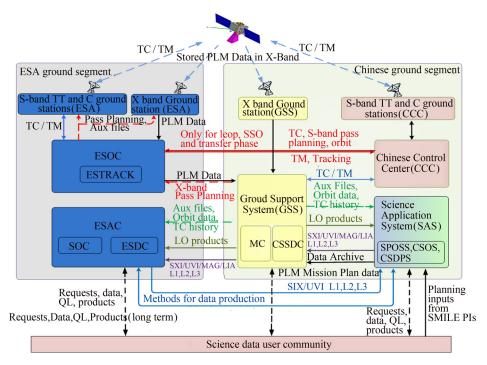


Fig. 7 Ground segment block diagram of SMILE mission

quirement Review), PF and PLM SRR and GS SRR, and joint mission SRR will be conducted in June 2018, after that SMILE mission of CAS will go into Phase B. ESA will make mission adoption in November 2018 and then will go into Phase B.

Acknowledgment SMILE Mission is a joint

project and gets the support from CAS and ESA. Thanks for the great support of the Strategic Priority Research Program. Also thanks to the cooperation and works of the study team: National Space Science Center, Shanghai Engineering Center of Microsat, CLTC, Shanghai Institute of Space Propulsion, National Center for Space Weather, Polar Research Institute of China.