1	Phytolith analysis reveals the intensity of past land use change in the Western Ghats biodiversity				
2	hotspot				
3	Sandra Nogué ^{1,2*} , Katie Whicher ¹ , Ambroise G Baker ^{1,3} , Shonil A Bhagwat ^{1,4} , Kathy J Willis ^{1,5,6}				
4					
5	¹ Long-Term Ecology Laboratory, Biodiversity Institute, Department of Zoology, University of Oxford,				
6	Oxford, United Kingdom.				
7	² Geography and Environment, University of Southampton, Highfield, Southampton SO17 1BJ, UK [.]				
8 9	³ Environmental Change Research Centre, Department of Geography, University College London, London, United Kingdom.				
10	⁴ Department of Geography, The Open University, Walton Hall, Milton Keynes, United Kingdom.				
11	⁵ Department of Biology, University of Bergen, Bergen, Norway				
12	⁶ Royal Botanical Gardens, Kew, Richmond, Surrey, United Kingdom.				
13					
14					
15 16					
17	Corresponding author: Geography and Environment, University of Southampton, Highfield,				
18	Southampton SO17 1BJ, UK. Sandra Nogué,. <u>s.nogue-bosch@soton.ac.uk</u>				
19	Tel:				
20					
21					
22					
23					
24					

25 Abstract

This paper presents a study of phytoliths (opal silica bodies from plants) from sediment sequences 26 27 obtained from two tropical forest patches in the Western Ghats of India: a sacred grove (sequence 28 covers last 550 cal years BP) and a forest patch in a plantation (sequence covers last 7500 cal years 29 BP). The sites are located at mid-elevation (c. 650- 1400 m above sea level) in a mosaic landscape 30 showing anthropogenic open habitats as well as some evergreen forests. The aim of this paper is to 31 evaluate the landscape composition of grassland and forest over time in the region, grassland being 32 invariably shaped by anthropogenic activities, particularly fire for cultivation. We identified and 33 classified phytoliths into 34 morphotypes from five taxonomic groups: Poaceae (grasses), 34 Cyperaceae (sedges), Arecaceae (palms), Pteridopsida (ferns) and woody dicotyledons (broad-leaved 35 trees and shrubs). We also calculated the humidity-aridity index (Iph). First, our results show that 36 grasses are the most represented phytolith types in both sites, followed by broad-leaved trees and 37 shrubs, palms, sedges, and ferns. Second, the highly variable climatic index lph over the last 1000 38 years suggest that changes in phytolith percentage (e.g. broad-leaved trees) might be caused by 39 human agro-pastoral activities, such as clearing through fires and irrigation. Prior to these human 40 activities, the phytolith signal for early Holocene climate is congruent with the existing literature. 41 Finally, this study compares new phytolith results with previous pollen data from the same sites. We 42 find good agreement between these two botanical proxies throughout, thus validating our findings. 43 We provide important evidence regarding the history of environmental change due to 44 anthropogenic activities in the Western Ghats. This has important implications because it provides 45 insights into how tropical forest will respond to increased intensity of human activities. 46 Keywords: land-use change, local dynamics, Holocene, Phytoliths, tropical forest, Western Ghats 47

48

49 **1. Introduction**

50 Recent palaeoecological studies in the Western Ghats of India have analysed fossil pollen grains and 51 charcoal time-series to show the importance of grassland-forest dynamics in a human modified 52 landscape (Bhagwat et al., 2012; Bhagwat et al., 2014). However, it is desirable to consolidate these 53 findings with an independent line of evidence and with an improved taxonomic identity of grasses 54 (Poaceae) and broad-leaved trees to better understand the dynamics of the whole system.

55 The origin of mid-elevation (c. 650- 1400 m a.s.l) grasslands vegetation mosaics in the Western Ghats 56 remains controversial because the date of initial forest removal for agricultural proposes is unattested. It is believed to be around 6000 and 3500 cal years BP (Caratini et al., 1994) but earlier 57 58 agricultural activities might have existed in the region throughout the Holocene (Caratini et al., 1994; 59 Chandran, 1997). It remains difficult to ascertain using pollen studies alone (e.g. Bhagwat et al. 2012, 60 2014) whether the grassland-forest dynamics are solely induced by human activities. . Therefore, 61 using phytolith as a proxy here we consolidate the understanding of landscape dynamics in the mid-62 elevation forest-grassland mosaics of the Western Ghats of India.

63 Except for a few cultivated grass species corresponding with cereal grains, the identification of 64 grasses in temporal sediment sequences has always been a challenge in palaeoecology due to the 65 limitations in identifying fossil pollen grains at sub-family level (Fearn, 1998). However, grasses are 66 excellent environmental indicators (Ghosh et al., 2011) and they also give information on dominant 67 photosynthetic pathways (C3 or C4 grasses) that can be directly interpreted in terms of 68 environmental and climatic conditions (Edwards et al., 2010; Gu et al., 2008; Strömberg, 2011). 69 Phytoliths, the opaline silica bodies precipitated in or between cells of plant tissues, form a useful 70 proxy because provide additional information about changes in grass diversity over time that pollen 71 grains alone do not. This information can provide further insights into whether the presence of 72 grassland in landscape mosaics is due to human activities, environmental causes or purely climatic 73 factors.

74	Phytoliths, provide robust information about identification of grasses often to subfamily level
75	(Piperno, 2006). For example, phytoliths have been successfully applied in palaeoecology and
76	archaeology to understand the consequences of slash-and-burn agricultures on vegetation (Piperno,
77	1989), to reconstruct humidity, temperature, and aridity (e.g Bremond et al., 2005, 2008), and to
78	understanding diet and past plant uses (e.g Harvey and Fuller, 2005; Saul et al., 2013). Moreover,
79	one of the main advantages of using phytoliths in multiproxy studies lies in their size, rate of
80	transport, and resistance to fire and changes in pH (e.g. Harvey and Fuller, 2005; Aleman et al., 2014;
81	Cabanes et al., 2015). This is particular useful when studying disturbed ecosystems such as the
82	human-dominated landscape of the Western Ghats (Ranganathan et al., 2008).
83	The aim of this paper is to improve our understanding of the landscape composition of grassland and
84	forest over time at mid-elevation evergreen forests in the Western Ghats of India using the analysis
85	of phytolith assemblages. The key question we are interested in answering is: what impact does the
86	increased intensity of human activities have on the Western Ghats landscape?
87	Our objectives are:
88	-Analyse the phytolith record for two cores from mid-elevation forest patches in the
89	Western Ghats region.
90	-Compare this phytolith record with previously published pollen record from the same cores
91	in order to improve our understanding of grass diversity and abundance over time.
92	-Discuss the nature and magnitude of anthropogenic and climatic vegetation changes on the
93	basis of the phytolith and pollen record at local scale and regional scale.
94	An accurate knowledge of forest-grassland dynamics in the region will improve our understanding of
95	human activities in the past, which has important implications because it provides insights into how
96	the tropical forest will respond to increased intensity of human activities in the future.

98 2. Regional setting

99 The Western Ghats of India was amongst ten regions in the world to be first identified as tropical 100 forest 'hotspots' by Norman Myers in 1988 (Myers et al., 2000). The study site was located in the 101 southwestern part of Kodagu district, Karnataka state in Southern India. The landscape in the study 102 sites is comprised of paddy cultivation in low-lying valleys, agroforestry systems on hill slopes, and 103 tropical forest patches. Among the forest patches, some are considered sacred groves, which are an 104 example of community-based conservation. In this phytolith study we extracted two sedimentary 105 cores from small wet forest hollow on the forest patch at the Bopaiah plantation (BOP, 12° 9' 14"N, 106 75° 42' 47.002"E) and on the Mythadi sacred grove site (MY, 12º 13' 13" N, 75º 47' 31" E), at 910 107 and 879 m a.s.l, respectively. BOP was a 172 cm sedimentary core extracted from a relatively flat 108 foothill forest patch in a coffee (Coffea arabica var. robusta) and betelnut palm (Areca catechu) 109 plantation. The MY sedimentary core was 44 cm in length and extracted from a sacred grove within 110 the same region (Fig. 1).

111

112 The vegetation of Western Ghats is divided into three major types (Daniels et al., 1995; Roy et al., 113 2015): 1) Tropical evergreen forest that can potentially cover 64 750 km², 2) Tropical evergreen forest that occurs adjoining with tropical evergreen and form a transition between evergreen forest 114 115 and moist deciduous forest, and 3) Tropical dry deciduous forests. Our study site falls in the mid 116 elevations (650- 1400 m a.s.l.) of the tropical evergreen forest dominated by Cullenia 117 (Bombacaceae), Palaquium (Sapotaceae), Aglaia (Meliaceae), Mallotus and Drypetes 118 (Euphorbiaceae). Trees from Dipeterocarpaceae (Hopea), Elaeocarpaceae, Flacourtiaceae, 119 Myristicaceae, and Myrtaceae are also well represented (Pascal 1988, Ganesh et al., 1996). Also in 120 the study site there are several "natural" palm species e.g. Corypha umbraculifera together with 121 betelnut palms located in plantations (Kulkarni and Mulani, 2004). 122 Most research on grasses in the grasslands of the Western Ghats has occurred in high-elevation 123 forests (1500 m a.s.l.)(e.g. Das et al., 2015). This is also the case with the review paper by Thomas

124 and Palmer (2007). They found that the montane grasslands and adjacent evergreen tropical forests 125 form a distinctive vegetation mosaic dominated by Eulalia phaeothrix and Dicanthium polyptychum 126 (Panicoideae). In mid-elevation the grass communities as far as the authors know, there are only a 127 few inventories. For example, Annaselvan and Parthasarathy (1999) found that in Varagaliar (600 m 128 a.s.l south of the study sites described in the present paper) of the 155 species of the understory, 65 129 are herbs (22.8%), 17 climbers (0.5%), 13 ferns (4.8%), 8 grasses (6.1%), and 4 sedges (0.4%). In 130 particular, the authors found 8 species of Poacaeae e.g. Paspalum conjugatum (Panicoideae). In 131 Karnataka, there is evidence of the presence of Arundinoideae (*Elytrophorus spicatus*), 132 Bambusoideae (Dendrocalamus strictus, Bambusa arundinacea), Chloridpoideae (Chloris barbata, 133 Cynodon dactylon), Panicoideae (Cenototheca lappacea, Oplismenus compositus) (e.g. Prasad, 1985; Surrey and Everett, 2000). According to the ecology of Pooideae grasses it is unlikely that they occur 134 135 in the environments of our study sites (Surrey and Everett, 2000). This subfamily is present in the 136 Nilgiri Hills at higher elevation and in open grasslands, not under the forest canopy (Singh 2003). 137 138 Finally, the Western Ghats receives rain from the southwest monsoon. The average annual rainfall in

the evergreen forests ranges from 3500-7500 mm. The climate is generally warm and humid with
maximum temperature of 30°C and minimum of 0°C in high elevations (Pascal 1982). More details
on the coring site can be found in Bhagwat et al. (2012) and Bhagwat et al. (2014).

142

143 **3. Material and Methods**

144 **3.1** Phytolith extraction, identification, and classification

145 From BOP site we analysed 19 samples covering 168 cm, and for MY, 9 samples over 36 cm.

146 Phytolith isolation from the core BOP and MY was carried out following Pipernos (1989) protocol.

147 The process includes: carbonate removal, deflocculation, oxidation, and gravity separation with a

heavy liquid. After drying, phytoliths were embedded in Canada balsam and transferred to slides for
microscopic observation.

150 Phytoliths were identified throughout the sedimentary sequence for MY, however several levels in 151 BOP had very low number of diagnostic phytoliths and so had to be excluded from our analysis. 152 Counts ranged from 200 to 300 taxonomically significant phytolith per sample. The identification 153 was carried out following relevant literature (Gu et al., 2008; Pearsall, 2013; Piperno, 1989; Piperno, 154 1998; Runge, 1999). Analyses were performed on relative counts (percentages). The phytoliths were 155 divided into morphotypes. BOP site contained 34 distinct morphotypes from 5 broad taxonomic 156 groups; and MY site, 27 distinct morphotypes from 5 groups. The broad taxonomic groups were 157 grasses (Poaceae) sedges (Cyperacaeae), ferns (Pteridopsida), palms (Arecaceae), and broad-leaved 158 trees (woody dicotyledons) (Fig. 2, Table, 1).

159 In the absence of a phytolith reference collection from modern vegetation at the coring sites, we 160 followed the most relevant literature and interpreted our phytolith morphotypes as described in 161 Table 1. In particular, we based our classification on Gu et al. (2008), another phytolith investigation 162 from dipterocarp evergreen forest in Asia. The attribution of some of our morphotypes to Poaceae 163 subfamilies such as Panicoideae remains tentative because a thorough investigation of all grass 164 species growing at the study sites and of their phytoliths was beyond the scope of this paper. The 165 approach we followed has been successful for many other palaeoecological phytolith studies in the past (see e.g. literature review in Piperno, 2006). Only the correct classification of phytoliths into 166 167 indicator of grasses and forest was critical in this study. It was not affected by the imperfect 168 knowledge of phytoliths produced by local flora because the distinction between our 5 broad 169 taxonomic groups is a very robust one that can be applied across the world. The phytolith 170 assemblages are compared with pollen time series from Bhagwat et al 2012 and Bhagwat et al 2014 (SI). 171

172

173 **3.3 Humidity-aridity index**

174 Some authors propose the use of phytolith indices to reconstruct changes in vegetation and climate, and previous studies have demonstrated that such indices have significant potential as climatic 175 176 indicators for sedimentary palaeoenvironmental interpretation (Parker et al., 2004, Bremond 2005, 177 2008). To interpret the phytolith assemblage we used the humidity-aridity index (Iph), determined 178 by the relative percentages of C4 plants in the grass assemblage. The Iph index relies on the 179 proportion of saddle phytoliths produced by Chloridoideae grasses. Because of the lack of modern 180 phytolith reference collection and because saddles can be produced by Bambusoideae (oblong 181 concave saddle or collapsed saddle), Arundinoideae (trapeziform saddle), as well as Chloridoideae 182 (square saddle) grasses in the region (Gu et al., 2008) (Table 1), the index should be interpreted with caution. Iph is calculated by the ratio of Chloridoideae: Chloridoideae + Panicoideae phytoliths. A 183 184 high lph value indicates a dominance of chloridoideae grasses, suggesting xeric (warm-dry) 185 conditions, while a low lph value indicates warm and humid conditions.

In addition, we calculated Cyperaceae percentages relative to the whole assemblage (sum of
identifiable phytolith) as this family of plant is considered to be a reliable indicator for wet local
conditions.

189 3.4 Geochronology

In this paper we used detail on C¹⁴ dates from Bhagwat et al 2012 and Bhagwat et al 2014. We established the chronology of the two sediment sequences by obtaining radiocarbon dates on each. Samples were measured at the Oxford Radiocarbon Accelerator Unit and 14CHRONO Centre at Queens University Belfast. Radiocarbon ages where calibrated using the IntCal13 dataset (Reimer *et al.*, 2013) to years before present (cal. years BP). For example, BOP at 164 cm was 6491 cal years BP. (OxA-16465) and My at 44 cm was 912 cal years BP (OxA-16771). Note that for MY we analysed the

196 first 36 cm with an estimated date of 550 cal years BP. Age-depth relationships where established197 using Clam (Blaauw, 2010).

198 **4. Results**

199 4.1 7000 years of phytolith assemblage

Grasses (45-68%) and broad-leaved trees and shrubs (8-30%) dominated the assemblage (Fig. 2).
From broad-leaved trees and shrubs category, globular granulate phytoliths were the best
represented in both sites (Fig. 1 and 2 in SI). Within the grass phytolith, bilobate morphotypes (peaks
of 15%, poss. subfamily Panicoideae), oblong concave saddles (peaks of 20%, poss. subfamily
Bambusoideae) and rondels (peaks of 20%) were the best represented. Palm (peaks of 12%), and
fern phytoliths (peaks of 7%) were visible throughout both cores.

206 For the forest patch in the plantation (BOP) in particular, oblong concave saddle (poss. subfamily 207 Bambusoideae), trapezoid saddles (poss. subfamily Arundinoideae), square saddles (poss. subfamily 208 Chloridoideae), and rondel morphotypes showed low percentages (maximum of 15%). During this 209 period there was also a general decrease in broad-leaved trees and shrubs (from 20% to 5%) most 210 noticeable in numbers of globular granulate phytoliths counted. This decrease in broad-leaved trees 211 and shrubs was followed by a decrease in ferns (from 8% to 5%), palms (from 12% to 5%), and an 212 increase in Cyperaceae (from 8% to 12%) during the period of time covering the last 3000 to 1000 213 years ago. For this site, the number of palm phytoliths recorded reached their peak at the top of the 214 core (15%). Grasses selected in figure 2b showed a general decrease of grasses morphotypes 3000 215 years ago, followed by an increase until 1000 years ago (Fig. 2).

As for the sacred site MY: grasses, Cyperaceae, ferns, broad-leaved trees, and palms were observed throughout the core. Grasses remained constant for the period 600 to 200 cal years BP. Then while, square saddles (poss. subfamily Chloridoideae), trapezoid saddles (poss. subfamily Arundinoideae) morphotypes increased; quadra-lobate (poss. subfamily Panicoideae) and oblong concave saddle

(poss, subfamily Bambusoideae) morphotypes, decreased. Broad-leaved trees and palms increased
for the last 150 years while grasses decreased. Cyperaceae and ferns remained highly variable
throughout the core.

223 Finally, as can be seen in figure 4, there is an excellent agreement between grass pollen and 224 phytoliths over time. Both time-series followed the same trend but with higher percentage values 225 for phytoliths than for pollen grains (Bhagwat et al., 2012; Bhagwat et al., 2014). In BOP site there is 226 a general increase of grasses two marked peaks at 4500 and 200 cal BP. In the case of the temporal 227 trends there is an increase towards the present in pollen percentages from 10% to 40% (with a peak 228 of 45%) and for phytoliths from 45% to 55% (with a peak of 70%). In the MY site, there is a general 229 decrease in grasses. The pollen data set showed a decrease from 45 % to 10% with a peak 300 years 230 ago of 40%. The phytolith data displayed a plateau of 60% with a slight increase from 550 to 300 cal 231 BP. During the last 100 years phytoliths decreased to 40%.

232 4.2 Cyperaceae and Humidity-aridity index

BOP humidity-aridity index displayed the following trends: during the oldest period covering 7500 to
6000 cal BP the lph index displayed the lowest values recorded, dropping from 0.19 to 0.07 (Fig. 3),
suggesting high humidity. The first lph value above 0.3 (indicative of aridity) is recorded at
approximately 5800 to 4400 cal years BP. This was complemented by a relatively low percentage of
Cyperaceae, an indicator of humidity. Finally, during the last 1000 years lph displayed high
fluctuation. There continues to be a general increase in lph values, with an alternation of arid and
humid periods.

Humidity-aridity index in the core MY was as follows: during the older period (approximately 550 to
200 cal BP) Iph values remained between 0.25 and 0.12, suggesting humidity. A general decrease in
the abundance of *Cyperaceae* is also observed (Fig. 2). Iph values in this part of the core remain
systematically low, until approximately 150 cal years BP, where a value of 0.31 is observed. This

period is also characterised by a sample where no Cyperaceae were present, suggesting punctualarid conditions.

246 **5. Discussion**

We start by highlighting the main local changes observed over the last 1000 years. We will end with a final section comparing our results with regional climatic trends, with emphasis on the earlier periods covered in our phytolith study. When possible we will refer to the taxonomic origin of each phytolith morphotype (table 1).

5.1 Phytoliths and local human activities in a forest patch in a coffee plantation (3500 cal years to present)

253 Research has shown that agricultural landscapes were established over 3000 years before present in 254 the Western Ghats (Ranganathan et al., 2008). The so-called megalithic period, between 3000 and 255 1000 years ago saw the Western Ghats be subjected to agro-pastoralism, and shifting cultivation. 256 Shifting cultivation includes felling of trees and clearing of lands prior to the sowing of seeds 257 (Saravanan, 2008). For example, the pollen record suggests cultivation began in the area 258 surrounding BOP at around 3000 cal years BP, with high levels of pollen of cultivated taxa being 259 detected at this time (Bhagwat et al., 2012). Moreover, according to Bhagwat et al. (2012) the local-260 scale fires start around 3500 cal years ago with a sharp peak between 2000 and 1500 years ago. This 261 fact together with the fossil pollen data suggests agriculture and other human impacts have been an 262 important driver of vegetation change during the last 3500 years (Fig. 4). Although we cannot 263 exclude climatic changes from our interpretation it has also been suggested that present climate was 264 established in the region 2200 years ago (Caratini et al. 1994; Giriraj et al. 2008; Bhagwat et al., 2012). We therefore, suggest that the decrease during the last 2000 years in broad-leaved trees in 265 266 the phytolith record may have some relation to this agricultural activity and not to climate change.

Also important is the slight increase seen at the very top of the core in broad-leaved trees phytoliths. The slight increase is interesting, as cultivators of betelnut palm and coffee are known to shade their crops with taller surrounding trees (Bhagwat et al., 2005). This fact is also supported by the palm spherical echinate phytolith morphotype, which show a steady increase throughout the last 1000 years, with a peak of 16% at the top of the core (Fig. 2). This modern peak in palm phytolith coincides with the current land use at the site i.e. cultivation of coffee and betelnut palm.

273 As anthropological research by Neilson et al (2008) shows, coffee has been cultivated in the Western 274 Ghats for centuries, possibly since the 16th century. In addition, this region was also affected by an 275 increase in the spice trade and extraction of ship wood (Chandran, 1997). As a result, large amounts 276 of wood and timber were exported from South India during 792-1882 AD (Saravanan, 2008). The 277 establishment of plantation crops and the beginning of state forestry management may have 278 resulted in new land management in the area (Chandran, 1997). In this context, and for the last 2000 279 years the highly variability of Iph may be attributed, as well, to the disturbances caused by humans, 280 such as clearing through fires and irrigation mechanisms that might have changed the soil water 281 balance. Although we can not rule out a decrease in water availability due to a weakening of 282 precipitation (but see Caratini 1994, Kodandapani et al. 2004), it is reasonable to assume that 283 increasing levels of disturbance might have been accompanied by variations in soil moisture (Daniels 284 et al., 1995).

5.2 Phytoliths and local human activities in a sacred grove (3500 cal years BP to present)

The MY sedimentary sequence comes from a sacred grove, and thus has been protected from cultivation and maintained by the local community (Bhagwat et al., 2005; Bhagwat et al., 2014). The vegetation we see today consists of evergreen forest (Bhagwat et al., 2005). Recent palaeoecological reconstruction indicated a transition from non-forest open landscape to tree-covered landscape at MY site suggesting that the establishment of the sacred groves may have occurred possibly around 400 cal years BP (Bhagwat et al., 2014). Since then, a change in vegetation is observed with an

292 increase of broad-leaved trees and a decrease in grasses. Our phytolith results confirm the pollen 293 data obtained in this palaeoecological study (Fig. 2, Fig. 4). However our new phytolith data set 294 provides some minor differences. For example, we show that grasses decrease at around 200 cal 295 year BP, while this trend started around 400 years ago according to the pollen record (Fig. 4). 296 Bambusoideae and Panicoideae are the first grasses to decrease followed by an increase in broad-297 leaved trees for the last 120 years (Fig. 2 and Fig. 4). The delayed increase in broad-leaved trees 298 phytoliths (200 years after evergreen forest pollen grains increased) might suggest a forest recovery 299 at landscape level, with tree pollen from nearby forest blown to the coring site, followed by a local 300 forest recovery during the last century.

These results suggest a good development of canopy cover modifying the microclimate and soil moisture due to increased shading of the forest floor (Fig.2 table 1). During this period then, the local community would have prevented the site from human disturbances such as intensive timber harvesting (Chandran, 1997), and instead used the site as an important source of non-timber products (Brown et al., 2006).

306 **5.3 Phytoliths in the regional context (7500 to 3500 cal years BP)**

Although the aim of this paper is to focus on the local ecological and climatic conditions, the Iph
index calculated compares well with regional patterns during the period of time between 7500 and
3500 cal years BP.

Multi-proxy palaeo-reconstructions of monsoon intensity in India have identified a range of arid and humid periods for the last 10,000 years. For example, research by Rajagopalan et al. (1997) in the Nilgiri hills, Western Ghats, found a moist period peaking between 10000 - 5000 cal BP, as a result of higher annual precipitation in Southern Asia. Also in Southern India, (Veena et al., 2014) found warm and dry climatic conditions between 6200 and 420 cal BP, but with short and intense wet phases. These wet events resulted from the strengthening of the monsoon causing rising water levels. These

climatic changes were inferred by changes in pollen composition, i.e. increase in evergreen forest
pollen types, increase in mangrove, and decrease in grasses. Therefore, our phytolith data might add
some information to these regional arid and wet events.

319 First, in the oldest section of the BOP sedimentary sequence (from 7500 to 6000 cal years BP) the 320 Iph displayed the lowest values (0.19 - 0.07) (Fig.3), suggesting high humidity. This is reflected in the 321 increase in: Cyperaceae and Panicoideae phytoliths. This wet phase, would have favoured the 322 expansion of forests within the Western Ghats, producing the high levels of soil moisture needed by 323 trees to remain sufficiently hydrated to perform photosynthesis (Kramer, 1969). This is reflected in 324 the peak abundance of globular granulate phytoliths in this period (18.81%). Relatively high 325 percentages of Bambusoideae and Arundinoideae grasses are also observed indicating a densely 326 forested environment. Thus, the dominance of phytoliths of broad-leaved trees and shrubs and low 327 Iph (<0.3) values correlate well with the regional records of the time. This also concurs with other 328 research demonstrating high annual precipitation during the early to mid-Holocene in southern Asia 329 (Tiwari et al., 2010).

330 Finally, an arid period at 3500 has been recorded from different sedimentary cores across India. For 331 example a drastic reduction in humidity from 3500 cal years BP has been found in a marine core off 332 the coast of Western India using δ 13C values and marine microfossils (Caratini et al., 1994). This arid 333 phase is also suggested by e.g. (Prasad et al., 2007) in Gujarat (eastern part of India) and (Phadtare, 334 2000) in the Himalayas. Within this period, our Iph show a general increase in values. This suggests 335 as well, an arid and warm period. This agreement is further supported by the extremely low values 336 of fern and *Cyperaceae* phytoliths around this time, both groups being strongly linked to high 337 moisture environments.

338 6. Conclusions

339	One of the main questions we were interested in this study was: what impact does the increased
340	intensity of human activities have on the Western Ghats landscape? The results obtained here
341	suggest that phytoliths analysis has great potential for the indication of local dynamics of
342	human/environmental relationships:
343	1) The highly variable of Iph for the last 1000 years may be attributed, to the disturbances caused by
344	humans, such as clearing through fires and irrigation.
345	2) We have seen that Panicoideae phytolith are the most abundant grasses in both sites, followed by
346	those originating from Bambusoideae, Chloridoideae, and Arundinoideae.
347	3) We can only provide limited information about crop composition. We know that the current crop
348	production in our sites is limited to coffee and betelnut plantations. In agreement with this, we have
349	not found any cereal phytolith at any time period. In addition, our record indicates an increase in
350	palm phytolith in the last 100 years, likely to reflect the establishment of Betelnut plantation.
351	4) The long-term vegetation trends presented here on the basis of in two cores, with differing
352	temporal resolutions might provide conservationists with valuable data for quantifying the impacts
353	of land-use on human dominated landscapes in tropical regions.
354	Finally, our phytoliths trends concur with the pollen data (Bhagwat et al., 2012; Bhagwat et al.,
355	2014). Such concurrence between different proxies is important when dealing with records from the
356	past.

357 Acknowledgements

This research was supported by the Leverhulme Trust grant (F/08 773/E) and the British Ecological
Society. We thank the Oxford Long-term Ecology Laboratory for stimulating discussion. Katie
Whicher thanks Keble Association at Keble College, Oxford for its role in funding the initial data
collection.

362 References

- 363 Aleman J C., Canal-Subitani S., Favier C., Bremond L., 2014. Influence of the local environment on
- lacustrine sedimentary phytolith records. Palaeogeography, Palaeoclimatology, Palaeoecology 414,273-283.
- Alexandre, A., Meunier, J.-D., Lézine, A.-M., Vincens, A., Schwartz, D., 1997. Phytoliths: indicators of
- 367 grassland dynamics during the late Holocene in intertropical Africa. Palaeogeography,
- 368 Palaeoclimatology, Palaeoecology 136, 213-229.
- Annaselvam, J., Parthasarathy, N., 1999. Inventories of understory plants in a tropical evergreen
- 370 forest in the Anamalais, Western Ghats, India. Ecotropica 5, 197-211.
- Barboni, D., Bonnefille, R., Alexandre, A., Meunier, J.D., 1999. Phytoliths as paleoenvironmental
- 372 indicators, West Side Middle Awash Valley, Ethiopia. Palaeogeography, Palaeoclimatology,
- 373 Palaeoecology 152, 87-100.
- 374 Bhagwat, S.A., Kushalappa, C.G., Williams, P.H., Brown, N.D., 2005. A Landscape Approach to
- Biodiversity Conservation of Sacred Groves in the Western Ghats of India. Conservation Biology 19,1853-1862.
- Bhagwat, S.A., Nogué, S., Willis, K.J., 2012. Resilience of an ancient tropical forest landscape to
 7500years of environmental change. Biological Conservation 153, 108-117.
- Bhagwat, S.A., Nogué, S., Willis, K.J., 2014. Cultural drivers of reforestation in tropical forest groves
- of the Western Ghats of India. Forest Ecology and Management 329, 393-400.
- 381 Biodiversity Information System. Indian Institute of Remote Sensing. http://bis.iirs.gov.in (last
- 382 accessed 20th November 2015).
- Bremond, L., Alexandre, A., Hély, C., Guiot, J., 2005. A phytolith index as a proxy of tree cover density
- in tropical areas: calibration with Leaf Area Index along a forest–savanna transect in southeastern
 Cameroon. Global and Planetary Change 45, 277-293.
- Bremond, L., Alexandre, A., Wooller, M.J., Hely, C., Williamson, D., Schafer, P.A., Majule, A., Guiot, J.,
- 2008. Phytolith indices as proxies of grass subfamilies on East African tropical mountains. Global and
 Blanetary Change 61, 200, 224
- 388 Planetary Change 61, 209-224.
- Brown, N., Bhagwat, S., Watkinson, S., 2006. Macrofungal diversity in fragmented and disturbed
 forests of the Western Ghats of India. Journal of Applied Ecology 43, 11-17.
- 391 Cabanes, D., Shahack-Gross, R., 2015. Understanding Fossil Phytolith Preservation: The Role of
- 392 Partial Dissolution in Paleoecology and Archaeology. PLoS ONE DOI: 10.1371/journal.pone.0125532
- 393 Caratini, C., Bentaleb, I., Fontugne, M., Morzadec-Kerfourn, M.T., Pascal, J.P., Tissot, C., 1994. A less
- humid climate since ca. 3500 yr B.P. from marine cores off Karwar, western India. Palaeogeography,
 Palaeoclimatology, Palaeoecology 109, 371-384.
- 396 Chandran, M.D., 1997. On the ecological history of the Western Ghats. Current Science.
- 397 Das, A., Nagendra, A., Anand, M., Bunyan, M., 2015. Topographic and Bioclimatic Determinants of
- 398the Occurrence of Forest and Grassland in Tropical Montane Forest-Grassland Mosaics of the
- 399 Western Ghats, India. PLoS One. 2015; 10(6): e0130566.
- 400 Daniels, R.J.R., Gadgil, M., Joshi, N.V., 1995. Impact of Human Extraction on Tropical Humid Forests
- 401 in the Western Ghats Uttara Kannada, South India. Journal of Applied Ecology 32, 866-874.
- 402 Edwards, E.J., Osborne, C.P., Strömberg, C.A., Smith, S.A., 2010. The origins of C4 grasslands:
- 403 integrating evolutionary and ecosystem science. science 328, 587-591.
- 404 Fearn, M.L., 1998. Phytoliths in sediment as indicators of grass pollen source. Review of
- 405 Palaeobotany and Palynology 103, 75-81.
- 406 Ganesh, T., Ganesan, R., Soubadra Devy, M., Davida, P., Bawa, KS., (1996). An assessment of plant
- 407 biodiversity at a mid elevation evergreen forest of Kalakad Mundanthurai Tiger Reserve, Western
- 408 Ghats, India. Current Science 71, 379-392.
- 409 Ghosh, R., Naskar, M., Bera, S., 2011. Phytolith assemblages of grasses from the Sunderbans, India
- 410 and their implications for the reconstruction of deltaic environments. Palaeoegeography,
- 411 Palaeoeclimatology, Palaeoecology 311, 93-102.

- 412 Gu, Y., Pearsall, D.M., Xie, S., Yu, J., 2008. Vegetation and fire history of a Chinese site in southern
- 413 tropical Xishuangbanna derived from phytolith and charcoal records from Holocene sediments.
- 414 Journal of Biogeography 35, 325-341.
- 415 Harvey, E.L., Fuller, D.Q., 2005. Investigating crop processing using phytolith analysis: the example of
- 416 rice and millets. Journal of Archaeological Science 32, 739-752.
- 417 Kramer, P.J., 1969. Plant and soil water relationships: a modern synthesis. Plant and soil water
- 418 relationships: a modern synthesis. New York: McGraw-Hill, New York, USA.
- 419 Kulkarni, AR., Mulani, RM., 2004. Indigenous palms of India. Current Science 86, 1598-1603.
- 420 Lo Seen, D., Ramesh, B., Nair, K., Martin, M., Arrouays, D., Bourgeon, G., 2010. Soil carbon stocks,
- 421 deforestation and land-cover changes in the Western Ghats biodiversity hotspot (India). Global
- 422 Change Biology 16, 1777-1792.
- 423 Messager, E., Lordkipanidze, D., Delhon, C., Ferring, C., 2010. Palaeoecological implications of the
- 424 Lower Pleistocene phytolith record from the Dmanisi Site (Georgia). Palaeogeography,
- 425 Palaeoclimatology, Palaeoecology 288, 1-13.
- 426 Myers, N., Mittermeier, R.A., Mittermeier, C.G., da Fonseca, G.A.B., Kent, J., 2000. Biodiversity
- 427 hotspots for conservation priorities. Nature 403, 853-858.
- 428 Neilson, J., 2008. Environmental Governance in the Coffee Forests of Kodagu, South India.
- 429 Transforming Cultures eJournal, 3(1), 185-195.
- 430 Parker, A.G., Eckersley, L., Smith, M.M., Goudie, A.S., Stokes, S., Ward, S., White, K., Hodson, M.J.,
- 431 2004. Holocene vegetation dynamics in the northeastern Rub' al-Khali desert, Arabian Peninsula: a
- 432 phytolith, pollen and carbon isotope study. Journal of Quaternary Science 19, 665-676.
- Pascal, JP., 1982. Bioclimates of the Western Ghats. Institute Française de Pondichery, Travaux de la
 Section Scientifique et Technique.
- 435 Pascal, jp., 1988. Explanatory Booklet on the Forest Map of South India. Sheets: Belgaum- Dharwar-
- 436 Panaji, Shimoga, Mercara-Mysore. Institut Français de Pondichery, Travaux de la Section Scientifique437 et Technique.
- 438 Pearsall, D.M., 2013. Paleoethnobotany: a handbook of procedures. Academic Press.
- 439 Phadtare, N.R., 2000. Sharp Decrease in Summer Monsoon Strength 4000–3500 cal yr B.P. in the
- 440 Central Higher Himalaya of India Based on Pollen Evidence from Alpine Peat. Quaternary Research441 53, 122-129.
- 442 Piperno, D.R., 1989. The occurrence of phytoliths in the reproductive structures of selected tropical
- 443 angiosperms and their significance in tropical paleoecology, paleoethnobotany and systematics.
- 444 Review of Palaeobotany and Palynology 61, 147-173.
- 445 Piperno, D.R., 1998. Opal phytoliths in Southeast Asian flora.
- 446 Piperno, D.R., 2006. Phytoliths: a comprehensive guide for archaeologists and paleoecologists.
- 447 Altamira Press, Oxford.
- 448 Prasad, V., 1985. Impact of grazing, fire and extraction on the bamboo (Dendrocalamus strictus and
- Bambusa arundinacea populations of Karnataka. Agriculture, Ecosystems & Environment 14, 1-14.
- 450 Prasad, V., Phartiyal, B., Sharma, A., 2007. Evidence of enhanced winter precipitation and the
- 451 prevalence of a cool and dry climate during the mid to late Holocene in mainland Gujarat, India. The
- 452 Holocene 17, 889-896.
- 453 Rajagopalan, G., Sukumar, R., Ramesh, B., Pant, R.K., 1997. Late Quaternary vegetational and
- 454 climatic changes from tropical peats in southern India An extended record up to 40,000 years BP.
 455 Current Science 73, 60-63.
- 456 Ranganathan, J., Daniels, R.J.R., Chandran, M.D.S., Ehrlich, P.R., Daily, G.C., 2008. Sustaining
- 457 biodiversity in ancient tropical countryside. Proceedings of the National Academy of Sciences 105,458 17852-17854.
- 459 Roy, PS., Behera, MD., Murthy, MSR., Roy, A., Singh, S., Kushwaha, SPS., Jha, CS., Sudhakar, S.,
- 460 Joshi, PK., Reddy, Ch, Gupta, S., Pujar, G., Dutt, CBS., Srivastava, VK., Porwal, MC., Tripathi, P., Singh,
- 461 JS., Chitale, V., Skidmore, AK., Rajshekhar, G., Kushwaha, D., Saran, S., Giriraj, A., Padalia, H., Kale,
- 462 M., Nandy, S., Jeganathan, S., Singh, CP., Chandrashekhar, MB., Pattanaik, C., Singh, DK., Devagiri,

- 463 GM., Talukdar, G., Panigrahy, R.K., Singh, H., Sharma, JR., Haridasan, K., Trivedi, S., Singh, KP.,
- 464 Kannan, L., Daniel, M., Misra, MK., Niphadkar, M., Nagbhatla, N., Prasad, N., Tripathi, OP., Rama, P., 465 Chandra Prasad, M., Dash, P., Qureshi, Q., Tripathi, SK., Ramesh, BR., Gowda, B., Tomar, S.,
- 466
- Romshoo, S., Giriraj, S., Ravan, SA., Behera, SQ., Paul, S., Das, AK., Ranganath, BK., Singh, TP., Sahu,
- 467 TR., Shankar, U., Menon, ARR., Srivastava, G., Sharma, S., Mohapatra, UB., Peddi, A., Rashid, H.,
- 468 Irfan Salroo, Hari Krishna, P PK Hajra, AO Vergheese, Shafique Matin, Swapnil A Chaudhary, Sonali 469 Ghosh, Udaya Lakshmi, Deepshikha Rawat, Kalpana Ambastha, P Kalpana, BSS Devi, Balakrishna
- 470 Gowda, KC Sharma, Prashant Mukharjee, Ajay Sharma, Priya Davidar, RR Venkata Raju, SS Ketewa,
- 471 Shashi Kant, Vatsavaya S Raju, BP Uniyal, Bijan Debnath, DK Rout, Rajesh Thapa, Shijo Joseph,
- 472 Pradeep Chhetri, Ramchandran, R., 2015. New vegetation type map of India prepared using satellite
- 473 remote sensing: Comparison with global vegetation maps and utilities. International Journal of
- 474 Applied Earth Observation and Geoinformation 39, 142-159.
- 475 Kodandapani, N., Cochrane, MA., Sukumar, R., 2004. Conservation threat of increasing fire
- 476 frequencies in the Western Ghats, India. Conservation Biology 18, 1553-1561.
- 477 Runge, F., 1999. The opal phytolith inventory of soils in central Africa —quantities, shapes,
- 478 classification, and spectra. Review of Palaeobotany and Palynology 107, 23-53.
- 479 Saravanan, V., 2008. Economic exploitation of forest resources in south India during the pre-Forest
- 480 Act colonial era, 1793-1882. International Forestry Review 10, 65-73.
- 481 Saul, H., Madella, M., Fischer, A., Glykou, A., Hartz, S., Craig, O.E., 2013. Phytoliths in Pottery Reveal 482 the Use of Spice in European Prehistoric Cuisine. PLoS ONE 8, e70583.
- 483 Singh, J N., 2003. Grasses and their hydro-edaphic characteristics in the grassland habitat of Nilgiris
- 484 Biosphere Reserve, Tamil Nadu. Bulletin of the Botanical Survey of India 45, 143-164.
- 485 Strömberg, C.A., 2011. Evolution of grasses and grassland ecosystems. Annual Review of Earth and 486 Planetary Sciences 39, 517-544.
- 487 Surrey, SWL., Everet, J., (2000) Grasses: Systematics and Evolution. CSIRO Publishing. Australia.
- 488 Thomas, SM., Palmer, MW., 2007. The montane grasslands of the Western Ghats, India: Community 489 ecology and conservation. Community Ecology 8, 67-73.
- 490 Tiwari, M., Ramesh, R., Bhushan, R., Sheshshayee, M.S., Somayajulu, B.L.K., Jull, A.J.T., Burr, G.S.,
- 491 2010. Did the Indo-Asian summer monsoon decrease during the Holocene following insolation?
- 492 Journal of Quaternary Science 25, 1179-1188.
- 493 Twiss, P.C., Suess, E., Smith, R.M., 1969. Morphological classification of grass phytoliths. Soil Science 494 Society of America Journal 33, 109-115.
- 495 Veena, M., Achyuthan, H., Eastoe, C., Farooqui, A., 2014. A multi-proxy reconstruction of monsoon
- 496 variability in the late Holocene, South India. Quaternary International 325, 63-73.
- 497
- 498 499 500 501 502 503 504 505
- 506


507 Figure captions

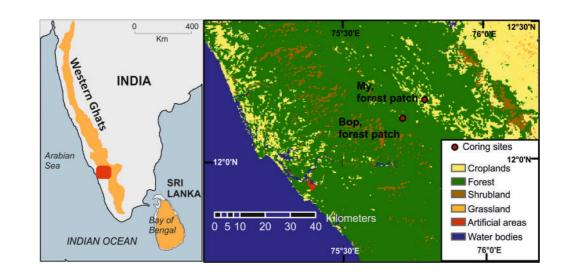
- **Figure 1.** Map of India showing the distribution of the Western Ghats and the location of the two
- 509 study sites. Map from figure b is from GlobCover (<u>http://due.esrin.esa.int/page_globcover.php</u>) and
- 510 it illustrated land cover types and the location of the two study sites.
- **Figure 2.** A) Percentage of phytolith grasses, ferns, palms, and broad-leaved trees for the two sites.
- 512 B) Selection of percentage of phytolith morphotypes.
- **Figure 3.** Trend of the humidity-aridity index (lph) over time for both sites.
- **Figure 4.** Comparison between the % of fossil grass pollen grains (Bhagwat et al., 2012; Bhagwat
- 515 et al., 2014) and phytoliths over time.

- **Table 1** Description of phytolith morphotypes, ecological interpretation and climatic index used.
- 528 Information from Gu et al., 2007; Piperno, 2006.


Phytolith morphotype	Taxonomic origin	English name	Ecological interpretation
Polihedrons with conical projection (<40 μm)	Cyperaceae	Sedges	Wet habitats, high soil moisture.
Spherical echinate (< 30 μm)	Arecaceae (=Palmae)	Palms	Plantations and forested environments. Warm and humid regions
Elongate undulating, prism sinuate	Pteridopsida	Ferns	Shady habitats
Globular with granulate surface	woody dicotyledons	Broad-leaved trees/shrubs	Forest habitats
Trapezoid saddle (<15 μm)	Poaceae (poss. Arundinoideae)	Grasses	Mostly C3 Grass from warm regions.
Collapsed saddle (<20 μm)	Poaceae (poss. Bambusoideae)	Grasses	Mostly C3 grasses in warm and humid regions.
Oblong concave saddle	Poaceae (poss. Bambusoideae)	Grasses	Mostly C3 grasses in warm and humid regions.
Square saddle (<15 μm)	Poaceae (poss. Chloridoideae)	Grasses	Mostly C4 grasses in warm, arid to semi-arid regions with low soil moisture.
Bilobate (<25 μm)	Poaceae (poss. Panicoideae)	Grasses	Mostly C4 grasses in warm an humid regions. Tropical regions with high soil moisture.
Quadra-lobate (<15 μm)	Poaceae (poss. Panicoideae or Chloridoideae)	Grasses	Grasses in warm regions
Trapeziform polylobates (<30 μm)	Poaceae	Grasses	
Rondel (<15 μm)	Poaceae	Grasses	

530	
531	
532	
533	









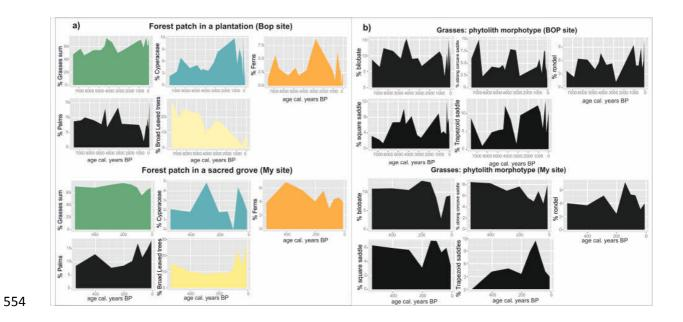
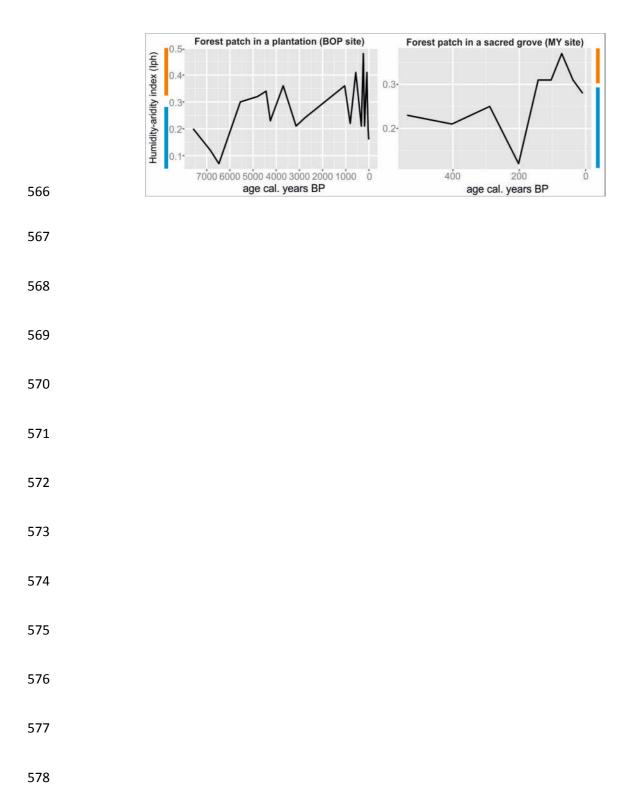


Figure 3





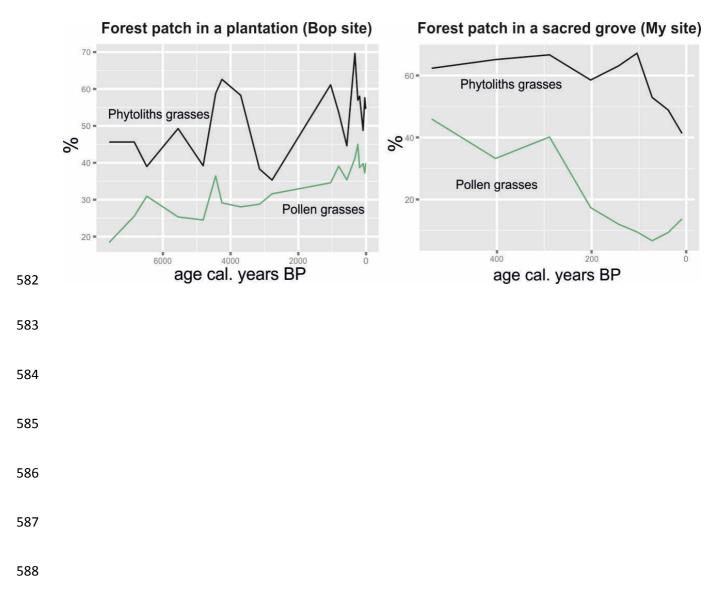


Figure 4